Appendix A Color Maps and Figures



Figure 6.3. Reporting Regions for the Global Modeling Results of the MA. The region labeled OECD does not correspond exactly with the actual member states of the OECD. Turkey, Mexico, and South Korea, member states of OECD, are reported here as part of the regions Northern Africa/Middle East, Latin America, and Asia, respectively. All countries in Central Europe are reported here as part of the OECD region. This reporting definition is used because regions have been aggregated from the regional definitions of the models used. IMAGE and WaterGAP models have used a slightly different definition. (Millennium Ecosystem Assessment)

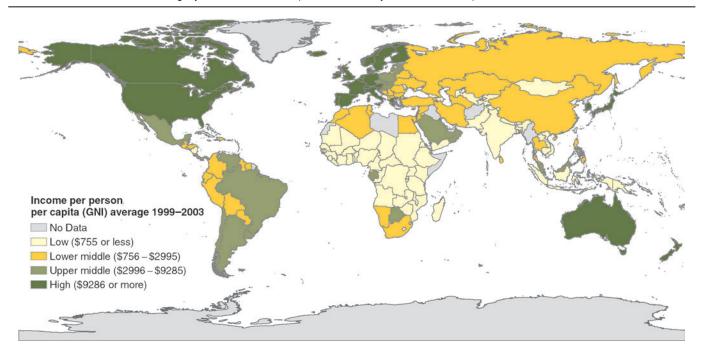


Figure 7.5. Income per Person, per Capita (GNI) Average, 1999–2003. National income is converted to U.S. dollars using the World Bank Atlas method. U.S. dollar values are obtained from domestic currencies using a three-year weighted average of the exchange rate. (World Bank 2003)

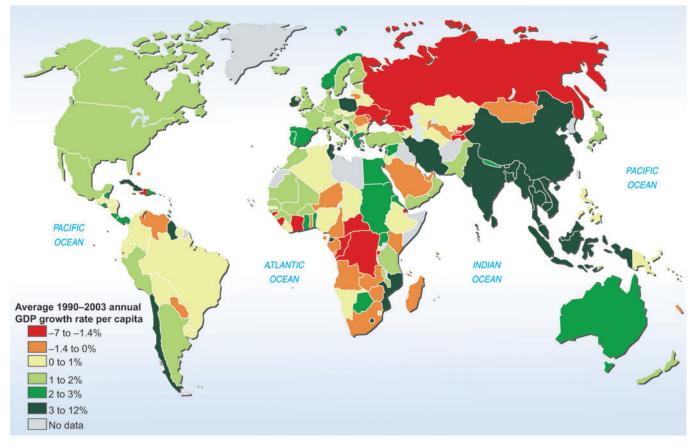


Figure 7.6a. Average GDP per Capita Annual Growth Rate, 1990-2003

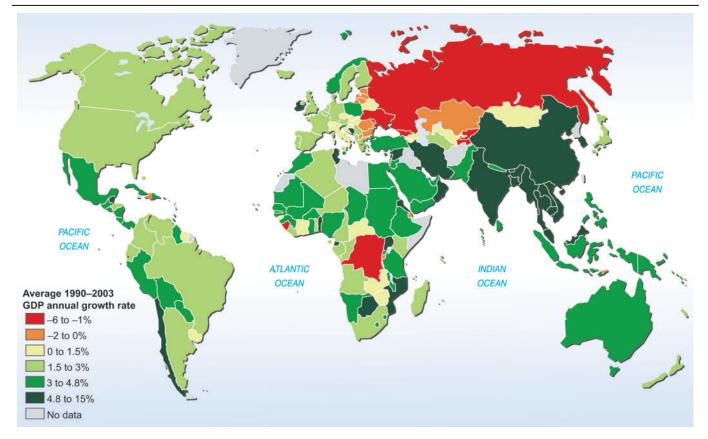
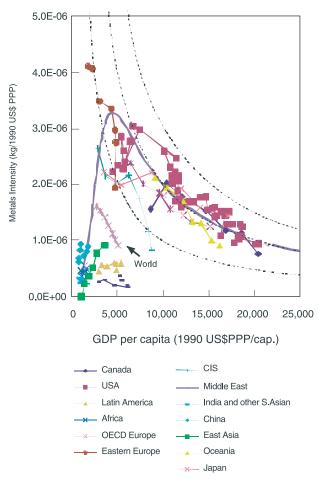
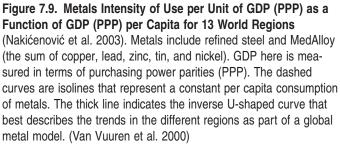


Figure 7.6b. Average GDP Annual Growth Rate, 1990–2003 (Based on data downloaded from the online World Bank database and reported in World Bank 2004.)





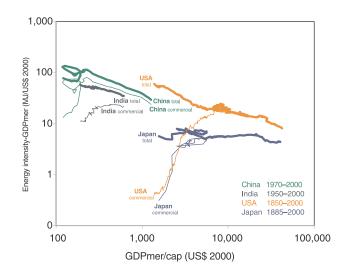


Figure 7.10. Energy Intensity Changes with Changes in per Capita Income for China, India, Japan, and United States. Historical data for the United States since 1800 are shown. Data are converted from domestic currencies using market exchange rates. (Nakicenovic et al. 1998)

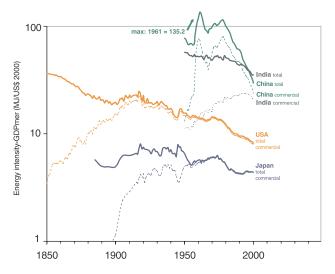


Figure 7.11. Energy Intensity Changes over Time for China, India, Japan, and United States. Data are converted from domestic currencies using market exchange rates. (Nakićenović et al. 1998)

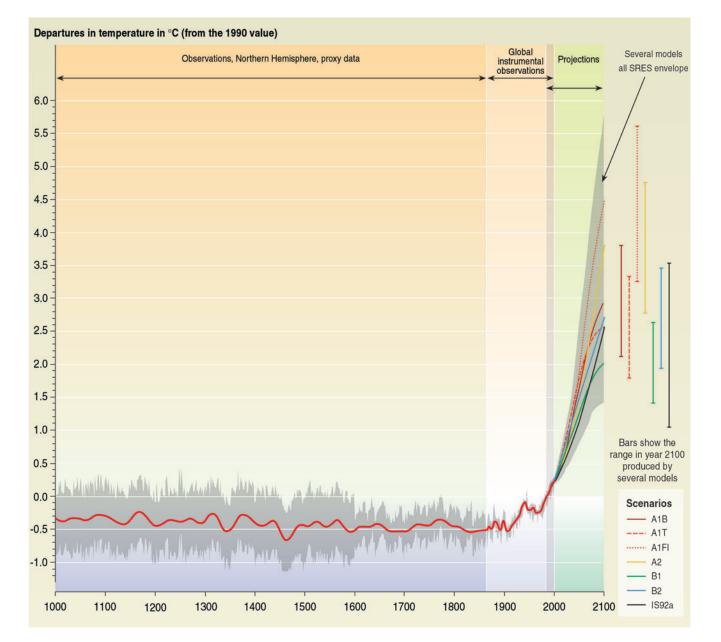


Figure 7.13. Variations of the Earth's Surface Temperature, 1000–2100. The temperature scale is a departure from the 1990 value. For 1000–1860: variations in average surface temperature of the Northern Hemisphere are shown (corresponding data from the Southern Hemisphere not available) reconstructed from proxy data (tree rings, corals, ice cores, and historical records). The line shows the 50-year average, the grey region the 96% confidence limit in the annual data. For 1860–2000: variations in observations of globally and annually averaged surface temperature from the instrumental record. The line shows the decadal average. For 2000–2100: scenarios and IS92a using a model with average climate sensitivity. The grey region marked "several models all IPCC SRES envelope" shows the range of results from the full range of 35 SRES scenarios in addition to those from a range of models with different climate sensitivities. (IPCC 2002)

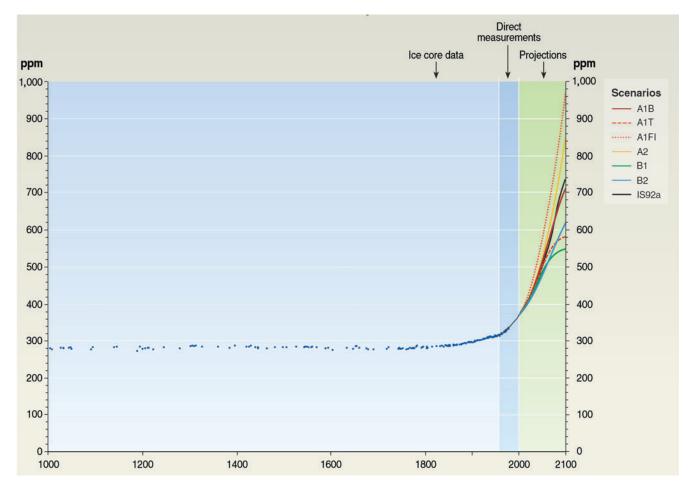


Figure 7.14. Past and Future Carbon Dioxide Concentrations. Atmospheric carbon dioxide concentrations from year 1000 to 2000 are from ice core data and from direct atmospheric measurements over the past few decades. Projections of carbon dioxide concentrations for 2000 to 2100 are based on six illustrative IPCC SRES scenarios and IS92a (for comparison with the IPCC Second Assessment Report). (IPCC 2002)



Global atmospheric concentrations of three well-mixed greenhouse gases

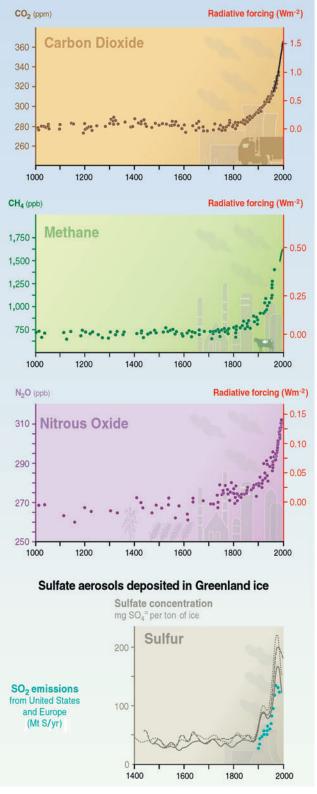


Figure 7.15. Concentration of Greenhouse Gases (IPCC 2002)

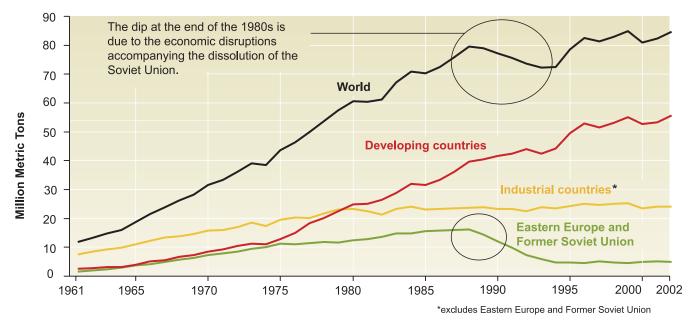


Figure 7.16. Trends in Global Consumption of Nitrogen Fertilizers, 1961-2001 (IFA 2004)

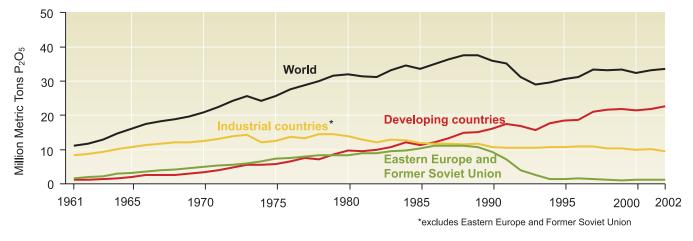


Figure 7.18. Trends in Global Consumption of Phosphate Fertilizer, 1961–2002 (IFA 2004)

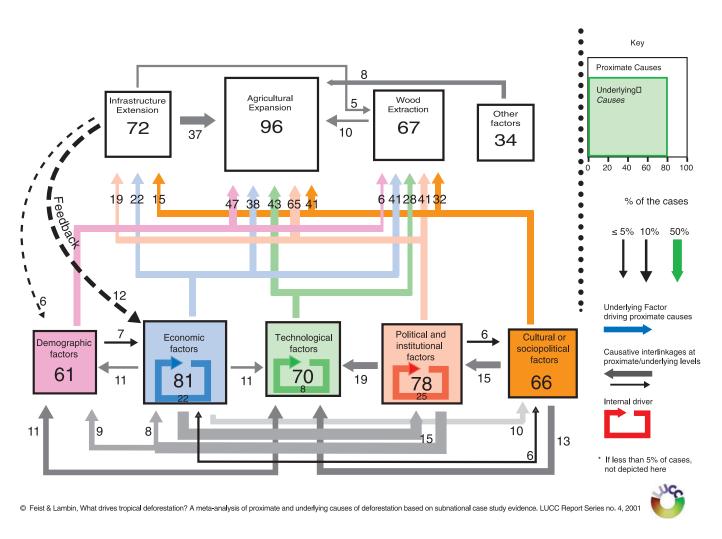


Figure 7.22. An Overview of the Causative Patterns of Tropical Deforestation (Geist and Lambin 2002)

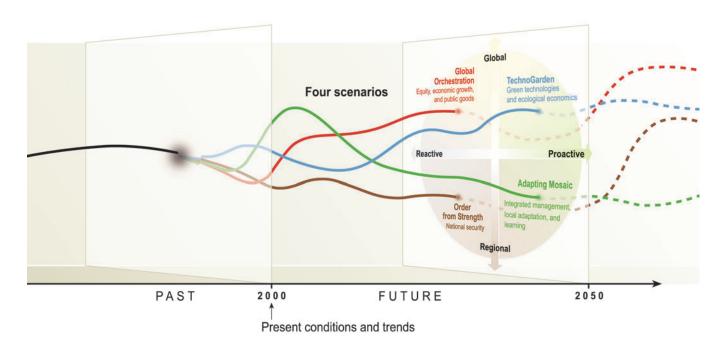
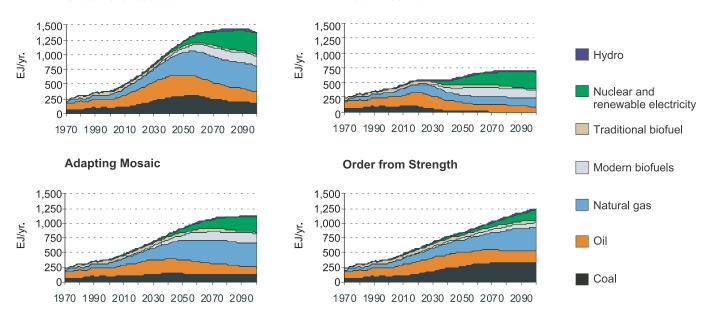
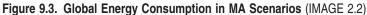


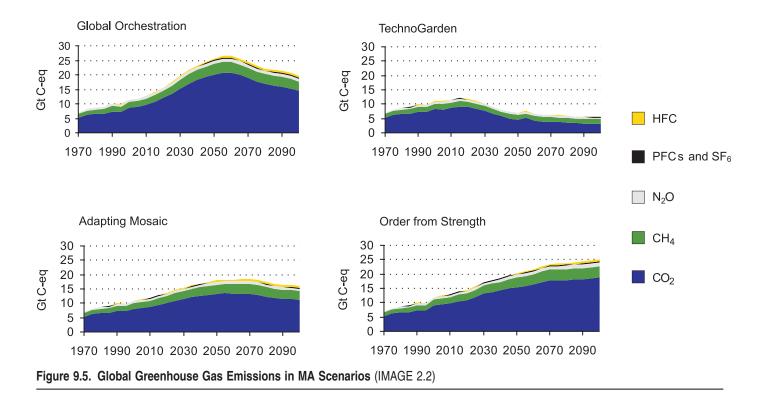
Figure 8.1. Prime Critical Uncertainties Distinguishing MA Scenarios



Global Orchestration







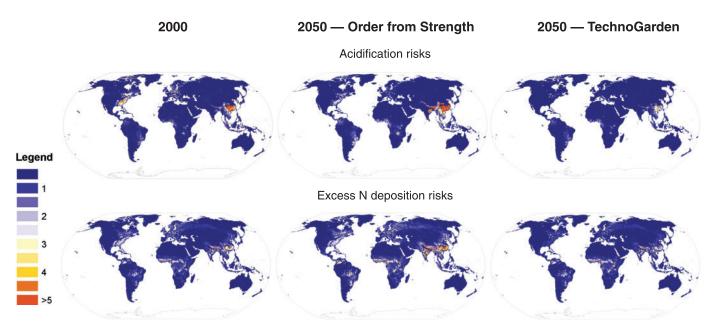


Figure 9.9. Exceeding of Acidification and Nitrogen Deposition Critical Loads in the Order from Strength and TechnoGarden Scenarios in 2050 (IMAGE 2.2)

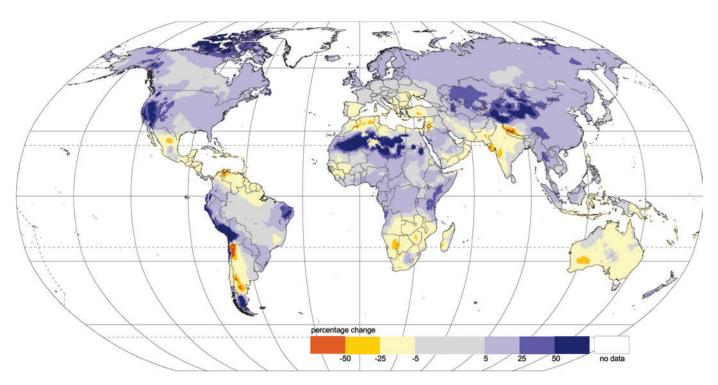


Figure 9.12. Change in Precipitation in 2050 Compared with Current Climate under the Global Orchestration Scenario (IMAGE 2.2)

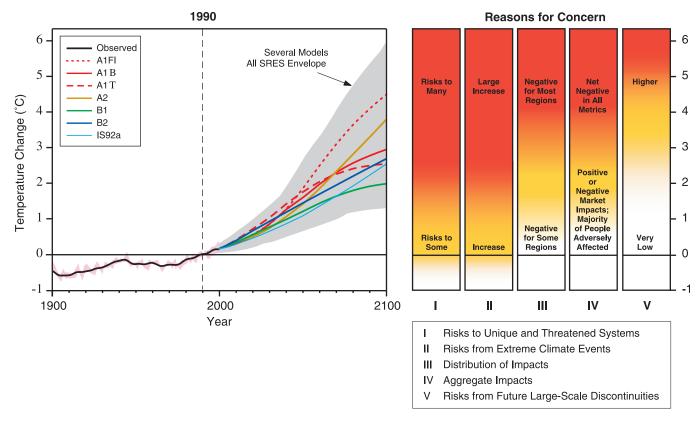


Figure 9.13. Causes of Concern in Third Assessment Report of the IPCC (IPCC 2001)

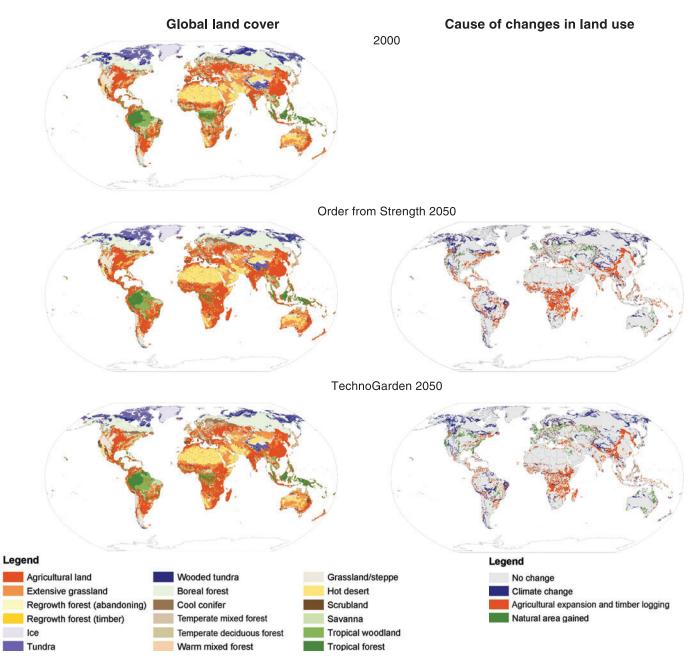
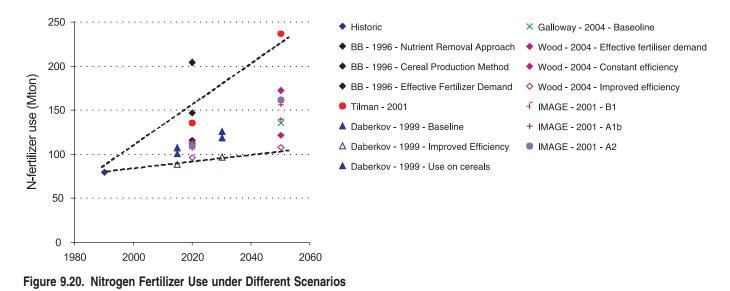


Figure 9.18. Land Use Patterns in Two Scenarios in 2050. The maps on the left indicate global cover in 2000 and 2050. The maps on the right indicate the cause of changes in land use between 2000 and 2050, including shifts in biome types as a result of climate change. (IMAGE 2.2)



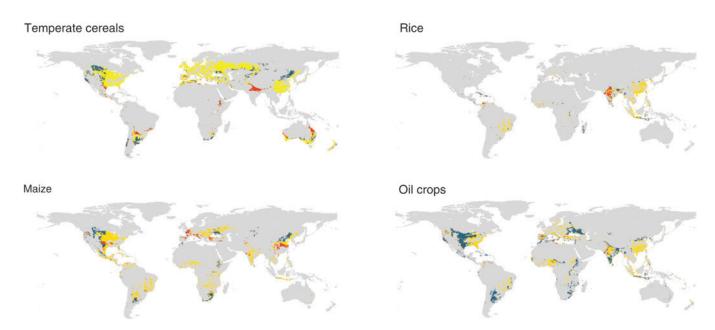


Figure 9.28. Crop Yield for the Order from Strength Scenario from 2000 to 2100. Red indicates a significant decrease; yellow for a stable yield; blue signifies a significant increase. (IMAGE 2.2)

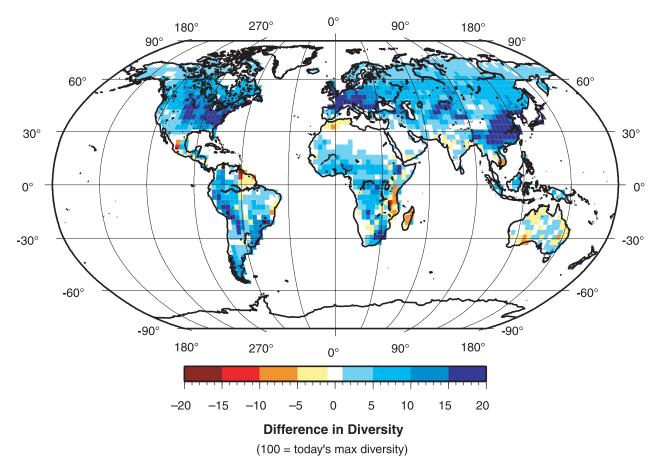


Figure 10.10 Potential Plant-Species Diversity as Determined by Climate Patterns. Blue tones represent increases in diversity relative to present, and reddish tones represent decreases in diversity. Potential plant-species diversity represents diversity when ecosystems reach equilibrium with climate. (Millennium Ecosystem Assessment)

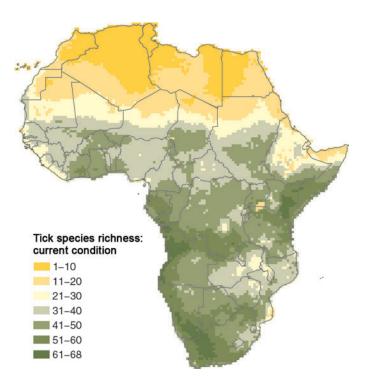
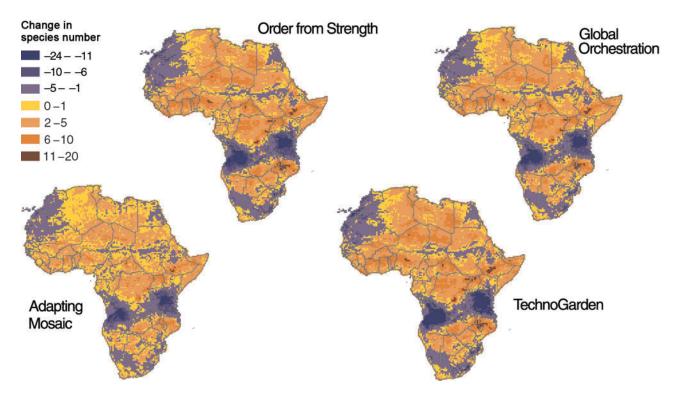
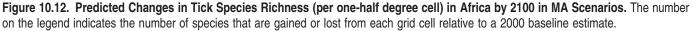


Figure 10.11. Species Richness of African Ticks in 2000, at a Resolution of 0.5 Degrees. This map is based on climate-driven estimates of species ranges for 73 of the approximately 240 African species. The numbers in the legend indicate the number of tick species by grid cell. Tick species richness is highest in East Africa, Kenya, and Tanzania. There are pockets of high diversity in the Eastern Highlands of Malawi and Zimbabwe, the Cape, and West Africa; the lowest species richness occurs in the desert areas.





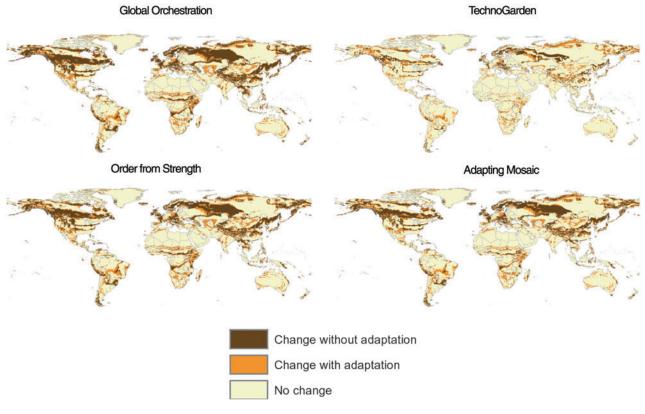
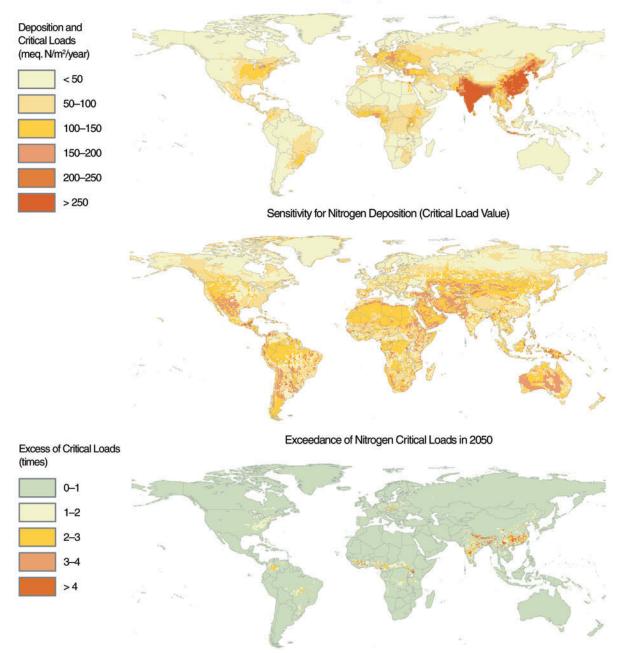


Figure 10.13. Threat to Natural Ecosystems from Climate Change Following the Biome Approach in the IMAGE 2.2 Model in MA Scenarios



Nitrogen Deposition in 2050



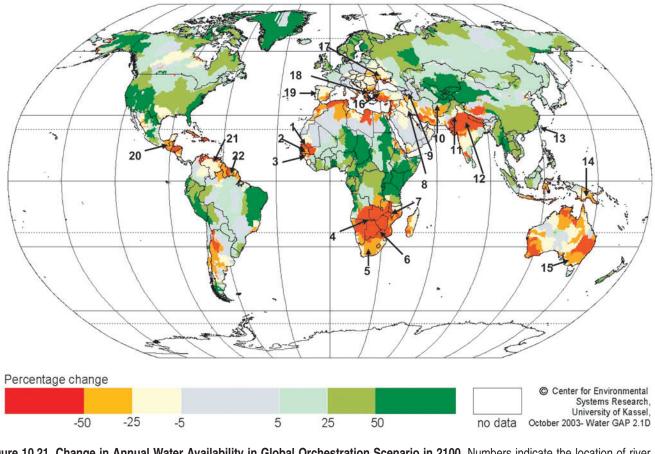


Figure 10.21. Change in Annual Water Availability in Global Orchestration Scenario in 2100. Numbers indicate the location of river basins in Figure 10.20. Shades from grey through red indicate regions that are drying.

b) Order from Strength

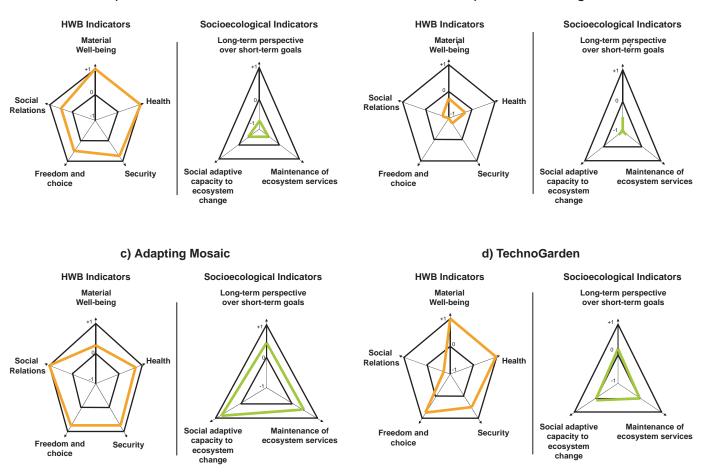


Figure 11.1. Changes in Human Well-being and Socioecological Indicators for MA Scenarios, 2000–50. Each axis in the star diagrams on the left represents one of the five human well-being (HWB) components as defined by the MA Conceptual Framework. The area inside the pentagon represents HWB as a whole. The '0' line represents the status of each of these components in 2000. If the yellow line moves more toward the center of the pentagon, this HWB component deteriorates in relative terms between today and 2050; if it moves toward the outer edges of the pentagon it improves. The diagrams on the right show the changes for three indicators representing socioecological variables. The '0' line represents the current status. If the green line moves toward the center of the triangle, the status of the indicator deteriorates in relative terms compared with today; if it moves more toward the outer edges of the triangle it improves.

a) Global Orchestration

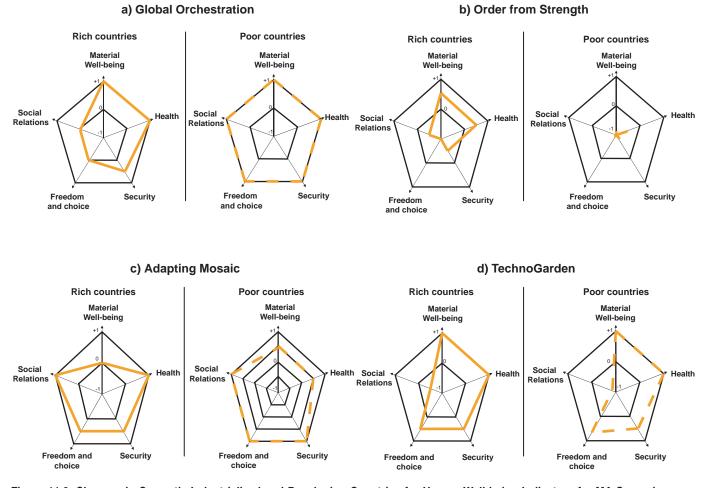


Figure 11.2. Changes in Currently Industrialized and Developing Countries for Human Well-being Indicators for MA Scenarios, Today–2050. Each axis in the star diagrams on the left represents one of the five human well-being (HWB) components as defined by the MA Conceptual Framework. The area marked by the lines between the arrows represents HWB as a whole. The '0' line represents the status of each of these components today. If the yellow line moves more toward the center of the pentagon, this HWB component deteriorates in relative terms between today and 2050; if it moves toward the outer edges of the pentagon HWB improves.

Appendix B Authors

Argentina

Ana Parma, Centro Nacional Patagonico Miguel Pascual, Centro Nacional Patagonico Marina Gonzalez Polo, Universidad de Buenos Aires Elda Tancredi, Lujan National University

Australia

Colin Butler, Australian National University Steven Cork, CSIRO Australia and Land & Water Australia

Austria

Nebojsa Nakićenović, International Institute for Applied Systems Analysis and Vienna University of Technology

Brian O'Neill, International Institute for Applied Systems Analysis

Brazil

Eduardo Mario Mendiondo, Universidade de São Paolo

Canada

Jacqueline Alder, University of British Columbia William Wai Lung Cheung, University of British Columbia Villy Christensen, University of British Columbia Garry Peterson, McGill University John Robinson, University of British Columbia Marguerite A. Xenopoulos, Trent University

China

Shiming Ma, Chinese Academy of Agricultural Sciences

Germany

Joseph Alcamo, University of Kassel Wolfgang Cramer, Potsdam Institute for Climate Impact Research Martina Floerke, University of Kassel Michael Märker, University of Potsdam Gerhard Petschel-Held, Potsdam Institute for Climate Impact Research Kerstin Schulze, University of Kassel Volkmar Wolters, Justus-Liebig-University Giessen

Ghana

Julius Fobil, University of Ghana

Hungary

Eva Hizsnyik, International Institute for Applied Systems Analysis Ferenc L. Toth, International Atomic Energy Agency

Japan

Toshihiko Masui, National Institute for Environmental Studies Tsuneyuki Morita,¹ National Institute for Environmental Studies Kiyoshi Takahashi, National Institute for Environmental Studies

¹ Deceased.

Kenya

Willis Oluoch-Kosura, University of Nairobi

The Netherlands

- Lex Bouwman, Netherlands Environment Assessment Agency (MNP/ RIVM)
- Bert de Vries, Netherlands Environment Assessment Agency (MNP/ RIVM)
- Bas Eickhout, Netherlands Environment Assessment Agency (MNP/ RIVM)

Pavel Kabat, ALTERRA Green World Research

Marja Spierenburg, Free University of Amsterdam

Detlef van Vuuren, Netherlands Environment Assessment Agency (MNP/RIVM)

New Zealand

Simon Hales, Wellington School of Medicine & Health Sciences

Portugal

Inês Gomes, Faculdade de Ciências da Universidade de Lisboa
Henrique Miguel Pereira, Faculdade de Ciências da Universidade de Lisboa
Cibele Queiroz, Faculdade de Ciências da Universidade de Lisboa

Russian Federation

Andrei Zaitsev, Institute for the Problems of Ecology and Evolution

Spain

Diana E. Marco, Estación Experimental del Zaidin, CSIC

Trinidad and Tobago

John R. B. Agard, University of the West Indies Danielle Deane, The Hewlett Foundation

United Kingdom

Joanna House, University of Bristol Andrew Stott, Department for Environment, Food and Rural Affairs Paul Wilkinson, London School of Hygiene and Tropical Medicine

United States

T. Douglas Beard Jr., U.S. Geological Survey Asmeret Asefaw Berhe, University of California-Berkeley Elena M. Bennett, University of Wisconsin Stephen R. Carpenter, University of Wisconsin Edward R. Carr, University of South Carolina Kenneth G. Cassman, University of Nebraska-Lincoln Graeme S. Cumming, University of Florida Ruth DeFries, University of Maryland Robert Dickinson, Georgia Institute of Technology Thomas Dietz, Michigan State University Achim Dobermann, University of Nebraska-Lincoln Andrew Dobson, Princeton University Jonathan Foley, University of Wisconsin Jacqueline Geoghegan, Clark University Elisabeth Holland, National Center for Atmospheric Research Anthony Janetos, The H. John Heinz III Center for Science, Economics, and the Environment Peter Kareiva, TNC-The Nature Conservancy Axel Kleidon, University of Maryland Hillel Koren, University of North Carolina, Chapel Hill, and U.S. Environmental Protection Agency Rattan Lal, Ohio State University Marc Levy, Columbia University David Lodge, University of Notre Dame Steven Manson, University of Minnesota Fran Monks, Washington, DC Harold Mooney, Stanford University Gerald C. Nelson, University of Illinois Richard B. Norgaard, University of California-Berkeley Dennis Ojima, Colorado State University Jacob Park, Green Mountain College Paul Raskin, Tellus Institute/Stockholm Environment Institute

Claudia Ringler, International Food Policy Research Institute Mark Rosegrant, International Food Policy Research Institute James A. Rusak, University of Wisconsin Osvaldo E. Sala, Brown University Kathryn Saterson, Duke University B.L. Turner II, Clark University Diana Wall, Colorado State University Robert Watson, The World Bank

Venezuela

Jon Paul Rodríguez, Instituto Venezolano de Investigaciones Científicas

Zambia

Michael Mutale, Department of Water Affairs

International Organizations

Carlos Corvalan, World Health Organization Jacqueline McGlade, European Environment Agency Prabhu L. Pingali, Food and Agriculture Organization of the UN Teresa Ribeiro, European Environment Agency Monika B. Zurek, Food and Agriculture Organization of the UN

Appendix C Abbreviations and Acronyms

AI	aridity index	CIFOR	Center for International Forestry Research
AKRSP	Aga Khan Rural Support Programme	CITES	Convention on International Trade in Endangered
AMF	arbuscular mycorrhizal fungi		Species of Wild Fauna and Flora
ASB	alternatives to slash-and-burn	CMS	Convention on the Conservation of Migratory Species of Wild Animals (Bonn Convention)
ASOMPH	Asian Symposium on Medicinal Plants, Spices and Other Natural Products	CONICET	Consejo de Investigaciones Científicas y Técnicas (Argentina)
AVHRR	advanced very high resolution radiometer	СОР	Conference of the Parties (of treaties)
BCA	benefit-cost analysis	CPF	Collaborative Partnership on Forests
BGP	Biogeochemical Province		L L
BII	Biodiversity Intactness Index	CSIR	Council for Scientific and Industrial Research (South Africa)
BMI	body mass index	CV	contingent valuation
BNF	biological nitrogen fixation	CVM	contingent valuation method
BOOT	build-own-operate-transfer	DAF	decision analytical framework
BRT	Bus Rapid Transit (Brazil)	DALY	disability-adjusted life year
BSE	bovine spongiform encephalopathy	DDT	dichloro diphenyl trichloroethane
Bt	Bacillus thuringiensis	DES	dietary energy supply
C&I	criteria and indicators	DHF	dengue hemorrhagic fever
CAFO	concentrated animal feeding operations		
CAP	Common Agricultural Policy (of the European Union)	DHS	demographic and health surveys
CAREC	Central Asia Regional Environment Centre	DMS	dimethyl sulfide
CBA	cost-benefit analysis	DPSEEA	driving forces-pressure-state-exposure-effect-action
CBD	Convention on Biological Diversity	DPSIR	driver-pressure-state-impact-response
СВО	community-based organization	DSF	dust storm frequency
CCAMLR	Commission for the Conservation of Antarctic Marine	DU	Dobson Units
	Living Resources	EEA	European Environment Agency
CCN	cloud condensation nuclei	EEZ	exclusive economic zone
CCS	CO ₂ capture and storage	EGS	ecosystem global scenario
CDM	Clean Development Mechanism	EHI	environmental health indicator
CEA	cost-effectiveness analysis	EIA	environmental impact assessment
CENICAFE	Centro Nacional de Investigaciones de Café (Colombia)	EID	emerging infectious disease
CFCs	chlorofluorocarbons		
CGIAR	Consultative Group on International Agricultural Research	EKC EMF	Environmental Kuznets Curve ectomycorrhizal fungi

540 Ecosystems and Human Well-being: Scenarios

E/MSY	extinctions per million species per year	HWB	human well-being
ENSO	El Niño/Southern Oscillation	IAA	integrated agriculture-aquaculture
EPA	Environmental Protection Agency (United States)	IAM	integrated assessment model
EPI	environmental policy integration	IBI	Index of Biotic Integrity
EU	European Union	ICBG	International Cooperative Biodiversity Groups
EU ETS	European Union Emissions Trading System	ICDP	integrated conservation and development project
FAO	Food and Agriculture Organization (United Nations)	ICJ	International Court of Justice
FAPRI	Food and Agriculture Policy Research Institute	ICRAF	International Center for Research in Agroforestry
FLEGT	Forest Law Enforcement, Governance, and Trade	ICRW	International Convention for the Regulation of
FRA	Forest Resources Assessment	ICSU	Whaling International Council for Science
FSC	Forest Stewardship Council	ICZM	
GATS	General Agreement on Trade and Services	IDRC	integrated coastal zone management International Development Research Centre (Canada)
GATT	General Agreement on Tariffs and Trade	IEA	International Energy Agency
GCM	general circulation model	IEG	international environmental governance
GDI	Gender-related Development Index	IEK	indigenous ecological knowledge
GDP	gross domestic product	IFPRI	International Food Policy Research Institute
GEF	Global Environment Facility	IGBP	International Geosphere-Biosphere Program
GEO	Global Environment Outlook	IIASA	International Institute for Applied Systems Analysis
GHG	greenhouse gases	IK	indigenous knowledge
GIS	geographic information system	ILO	International Labour Organization
GIWA	Global International Waters Assessment	IMF	International Monetary Fund
GLASOD	Global Assessment of Soil Degradation	IMPACT	International Model for Policy Analysis of Agricultural
GLC	Global Land Cover		Commodities and Trade
GLOF	Glacier Lake Outburst Flood	IMR	infant mortality rate
GM	genetic modification	INESI	International Network of Sustainability Initiatives (hypothetical, in <i>Scenarios</i>)
GMO	genetically modified organism	INTA	Instituto Nacional de Tecnología Agropecuaria (Argentina)
GNI	gross national income	IPAT	impact of population, affluence, technology
GNP	gross national product	IPCC	Intergovernmental Panel on Climate Change
GPS	Global Positioning System	IPM	integrated pest management
GRoWI	Global Review of Wetland Resources and Priorities for Wetland Inventory	IPR	intellectual property rights
GSG	Global Scenarios Group	IRBM	integrated river basin management
GSPC	Global Strategy for Plant Conservation	ISEH	International Society for Ecosystem Health
GtC-eq	gigatons of carbon equivalent	ISO	International Organization for Standardization
GWP	global warming potential	ITPGR	International Treaty on Plant Genetic Resources for Food and Agriculture
HDI	Human Development Index	ITQs	individual transferable quotas
HIA	health impact assessment	ITTO	International Tropical Timber Organization
HIPC	heavily indebted poor countries	IUCN	World Conservation Union
HPI	Human Poverty Index	IUU	illegal, unregulated, and unreported (fishing)
HPS	hantavirus pulmonary syndrome	IVM	integrated vector management

Abbreviations and Acronyms 541

IWMI	International Water Management Institute	NGO	nongovernmental organization
IWRM	integrated water resources management	NIH	National Institutes of Health (United States)
JDSD	Johannesburg Declaration on Sustainable Development	NMHC	non-methane hydrocarbons
Л	joint implementation	NOAA	National Oceanographic and Atmospheric
JMP	Joint Monitoring Program		Administration (United States)
LAC	Latin America and the Caribbean	NPP	net primary productivity
LAI	leaf area index	NSSD	national strategies for sustainable development
LARD	livelihood approaches to rural development	NUE	nitrogen use efficiency
LDC	least developed country	NWFP	non-wood forest product
LEK	local ecological knowledge	ODA	official development assistance
LME	large marine ecosystems	OECD	Organisation for Economic Co-operation and Development
LPI	Living Planet Index	OSB	oriented strand board
LSMS	Living Standards Measurement Study	OWL	other wooded land
LULUCF	land use, land use change, and forestry	РА	protected area
MA	Millennium Ecosystem Assessment	РАН	polycyclic aromatic hydrocarbons
MAI	mean annual increments	PCBs	polychlorinated biphenyls
MBI	market-based instruments	PEM	protein energy malnutrition
MCA	multicriteria analysis	PES	payment for environmental (or ecosystem) services
MDG	Millennium Development Goal	PFT	plant functional type
MEA	multilateral environmental agreement	PNG	Papua New Guinea
MENA	Middle East and North Africa	POPs	persistent organic pollutants
MER	market exchange rate	PPA	participatory poverty assessment
MHC	major histocompatibility complex	ppb	parts per billion
MICS	multiple indicator cluster surveys	PPI	potential Pareto improvement
MIT	Massachusetts Institute of Technology	ppm	parts per million
MPA	marine protected area	ppmv	parts per million by volume
MSVPA	multispecies virtual population analysis	PPP	purchasing power parity; also public-private partnership
NAP	National Action Program (of desertification convention)	ppt	parts per thousand
NBP	net biome productivity	PQLI	Physical Quality of Life Index
NCD	noncommunicable disease	PRA	participatory rural appraisal
NCS	National Conservation Strategy	PRSP	Poverty Reduction Strategy Paper
NCSD	national council for sustainable development	PSE	producer support estimate
NDVI	normalized difference vegetation index	PVA	population viability analysis
NE	effective size of a population	RANWA	Research and Action in Natural Wealth Administration
NEAP	national environmental action plan	RBO	river basin organization
NEP	new ecological paradigm; also net ecosystem productivity	RIDES	Recursos e Investigación para el Desarrollo Sustentable (Chile)
NEPAD	New Partnership for Africa's Development	RIL	reduced impact logging
NFAP	National Forestry Action Plan	RLI	Red List Index
NFP	national forest programs	RO	reverse osmosis

542 Ecosystems and Human Well-being: Scenarios

RUErain use efficiencyTWscawattSADCSundern African Development CommunityUNDUniversity of MarylandSADCSundern African Development Comfurino OrientericUNCDUnited Nationa Convention to Conduct Descrift calon DevelopmentSAMASouhern African Mallennium Ecosystem AssessmentUNCDUnited Nationa Convention on Environment and DevelopmentSAMspecia-stras radioonalityUNDUnited Nationa Convention on the AssessmentSAMspecia-stras radioonalityUNEUnited Nationa Convention on the AssesSARspecia-stras radioonalityUNECUnited Nationa Economic Communiton of European Communitor Of European Communi	RRA	rapid rural appraisal	TSU	Technical Support Unit
SADCC Contern African Development Coordination Conternation ConternationUNCCDUnited Nations Convention to Comba Desettification UNCEDSAMASouthern African Millennum Ecosystem AssessmentUNCLOSUnited Nations Convention on the Law of the SeaSARsuccural adjustment programUNCLOSUnited Nations Convention on the Law of the SeaSARsecses-area relationshipUNDPUnited Nations Educations Formonic Commission for FuropeSMSTSubsidiary Body on Scientific, Technical and Contrological Advice (of CUD)UNEFCUnited Nations Educational, Scientific and Colural OrganizationSEAEstaragic environmental assessmentUNESCOUnited Nations Educational, Scientific and Colural OrganizationSEAEsubsidiary Body on Scientific, Technical and Condocid Advice of CUD)UNISCOUnited Nations Educational, Scientific and Colural OrganizationSEAEsubsidiary Body on Scientific, Technical and Colural SeaUNISCOUnited Nations Educational, Scientific and Colural OrganizationSEAEsubsidiary Body on Scientific, Technical and Descile Conduct and Development Organization SeaUNISCOUnited Nations Educational Development Organization Organization (hypothetical Body, in ScientificSEAEsafainal developing statesUSAIDU.S. Agency for International DevelopmentSEAEsafainal developing statesUSAIDU.S. Department of AgricultureSEAEspecie Survial Commission Scientific Of the IPCCOUSAIDWorld Commission on DataSEAEspecie Survial Commission Gof UCN)WORDWorld Commiss	RUE	rain use efficiency	TW	terawatt
Icentive SoftwardCenter Contention or particular SoftwardContention Softward SoftwardContention Softward SoftwardSAPSouthen African Millemiant Ecosystem AssessmentUNCDUnited Nations Convention on the Law of the Sard SoftwardSARspecies-arca clationshipUNEQUnited Nations Convention on the Law of the Sard SoftwardSARSspecies-arca clationshipUNEQUnited Nations Economic Commission for Europe Comparization Commission for Europe SoftwardSARstandige conviound assessmentUNEQUnited Nations Environment Programme ComparizationSARstandige conviound assessmentUNEQUnited Nations Environment Programme ComparizationSARstandige conviound assessmentUNEQUnited Nations Environment Programme Comparization (hypothetical Comparization	SADC	Southern African Development Community	UMD	University of Maryland
SAMMASouthern African Millenman Ecosystem AssessmentUNCE DUnited Nations Conference on Environment and DevelopmentSAPstructural adjustment programUNCLOSUnited Nations Convention on the Law of the ScaSARspecies-ner relationshipUNDPUnited Nations Development ProgrammeSARSsevere actite respiratory syndromeUNECUnited Nations Economic Commission for EuropeSBSTASubidiary Body on Scientific, Technical and Technological Matrix (of CDD)UNECUnited Nations Educational, Scientific and Cultural OrganizationSEAEstrategic environmental assessmentUNEDOUnited Nations Industrial Development OrganizationSEMsubidiary Body on Scientific attrophicationUNEOUnited Nations Industrial Development OrganizationSEMsubidiary Body on Scientific attrophicationUNEOUnited Nations Industrial Development OrganizationSEMsubidiary Body on Scientific AttrophicationUNEOUnited Nations Industrial Development OrganizationSEMsubidiary Body on Scientific AttrophicationUNROUnited Nations Industrial Development OrganizationSEMsubidiary Body on Scientific Attrophication of Proceeding International DevelopmentUNROUNROSI	SADCC	Conference	UNCCD	United Nations Convention to Combat Desertification
SAPstructural adjustment programUNCLOSUnited Nations Convention on the Law of the SeaSARspecies-mer actationshipUNDUnited Nations Development ProgrammeSARSsevere actate respiratory syndromeUNRECUnited Nations Environment ProgrammeSBRTTASubsidiary Body on Scientific, Technical and technologial Advice (of CBD)UNRECUnited Nations Environment ProgrammeSEAstrategic environment assessmentUNBCUnited Nations Industrial Development OrganizationSEMsingle enginical models for europhicationUNRCUnited Nations Industrial Development OrganizationSFMstatiands forest managementUNROUnited Nations Industrial Development OrganizationSFMsistiands forest managementUNROUnited Nations Regional Organization (hypothetical body, in Senaros)SNMafeminimum standardUNROUNDP's Office to Combat DevelopmentSNMsistiands forest managementUSADU.S. Agency for International DevelopmentSNMsistiands forest managementUSADU.S. Department of AgricultureSNMsecor-wide approachWCWwindu waterSNMsecor-wide approachWCWWorld Unsiness Council of Statianab DevelopmentSNMsecor-wide approachWCWWorld Unsiness Council AgricultureSNMsecor-wide approachWCWWorld Unsiness Council AgricultureSNMsecor-wide approachWCWWorld Counsision on DarisTDGinduvide carchiWCWWorld Counsision on DarisTDG			UNCED	
SARSpecia-sura relationshipUNDUnited Nations Development ProgrammeSARsevere acute reginitory syndromeUNECEUnited Nations Environment ProgrammeSBSTTAsubsidiary Body on Scientific, Technical and technological Advec (of CBD)UNECOUnited Nations Educational, Scientific and Cultural OrganizationSEAstrategic environmental assessmentUNECOUnited Nations Educational, Scientific and Cultural OrganizationSEMsimple enpiried models for cutrophicationUNECOUnited Nations Industrial Development OrganizationSFMsustainable forest managementUNROUnited Nations Industrial Development OrganizationSFMsustainable forest managementUNROUnited Nations Regional Organization (hypotheticalSFMsustainable forest managementUSADUNDP's Office to Combat Desertification and DroughtSMSsife minimum standardUSADU.S. Agency for International DevelopmentSMAFsector-swide approachVWvirtual waterSRAFspecial Report on Emissions Scenarios (of the IPCC)USADVord Business Council for Sustainable DevelopmentSMAFtablovable carchWBCSDWorld Commission on DamsTCCtrablovable carchWECEWorld Commission on Environment and DevelopmentTBTtrablovable environmental impact assessmentWTPWorld Commission on Environment and DevelopmentTGTtrablovable environmental impact assessmentWTPWorld Commission on Environment and DevelopmentTBTtrablovable environmental impact assessment				-
SARSSevere acute registratory syndromeUNECEUnited Nations Economic Commission for EuropeSBSTTASubsidiary Body on Scientific, Technical and Technological Advice (of CBD)UNESCOUnited Nations Environment ProgrammeSEAstrategic environmental assessmentUNESCOUnited Nations Framework Convention on Climate ClanageSEMsimple empirical models for europhicationUNECCUnited Nations Industrial Development OrganizationSEMsustainable forest managementUNIDOUnited Nations Regional Organization (hyporhetical body, in Scanido)SIDSusali aland developing statesUNSOUNROP' Office to Combat Desertification and DroughtSOMsoli organic imattrUNSOUNDO' Voltale Organization (hyporhetical body, in Scanido)SNASspecial Report on Emissions Scenarios (of the IPCC)USDAU.S. Department of AgricultureSRAFspecial apprachVNCvialite organic compoundSNAPsector-wide apprachVNCvialite organic compoundSNAPtravel costWICSDWorld Commission on DamsTCCtravel costWICSDWorld Business Council for Statianable DevelopmentTBTribuyltinWICDWorld Business Council for Statianable DevelopmentTDRtravel cost methodWCMCWorld Husinession on DamsTCMtravel cost methodWICDWorld Husinession on DamsTBTAtrabional cological knowledgeWIPWorld Husines rational cologi prograsTBTAtrabional cological knowledgeWIPWorld Husin				
SBSTTASubsidiary Body on Scientific, Technical and Technological Advice (of CBD)UNEPCUnited Nations Environment Programme OrganizationSEAstrategic environmental assessmentUNESCOUnited Nations Framework Convention on Climate ChangeSEMEsimple empirical models for eutrophicationUNFCCUnited Nations Framework Convention on Climate ChangeSEMsocial-ecological systemUNROUnited Nations Industrial Development OrganizationSFMsateminhe forest managementUNROUUROUnited Nations Environment Jongput body in Senaries)SMSsafe minimum standardUNSOUJNDY Office to Combat Desertification and DroughtSOMsoil organic matterUSAIDUSAIDUSA Agency for International DevelopmentSRESSpecial Report on Emissions Scenarios (of the IPCC)USDAU.S. Agency for International DevelopmentSRCSpecies Survival Commission (of IUCN)VOCvolatile organic compoundSWAPsector-wide approachVWvirtual waterTACtrakel costWCDWorld Commission on DamsTCMtravel cost methodWCCDWorld Commission on DamsTDStotal dissolved solidsWFPWorld CongrazizonTDStotal dissolved solidsWFPWorld CongrazizonTDStotal dissolved solidsWFPWorld CongrazizonTDStotal dissolved solidsWFPWorld Meteorological Argence (of UNEP)TDStotal dissolved solidsWFPWorld Meteorological OrganizationTEMt	SAR	species-area relationship	UNDP	
Technological Advice (of CED)PNESCODirited Nations Educational, Scientific and Cultural OrganizationSEAstrategic environmental assessmentPNESCODirited Nations Framework Convention on Climate ChargeSEMsingle compirical models for currophicationPNFCODirited Nations Industrial Development OrganizationSEMsocial-ecological systemUNIDOUnited Nations Regional Organization (hypothetical Biols on and liked developing statesUNROUNID's Office to Combat DevelopmentSIMSafminimum standardUSAUSA Sciency for International DevelopmentSMMologanization (of IUCN)USAUSA Sciency for International DevelopmentSRAPsector-wide approachUSAUsal aderection and provideSIMAsector-wide approachWCMVictual waterTACtradel development rightsWCMWorld Commission on DamsTACtradel contendodWCMWorld Commission on DamsTACtradel contendodWCMWorld Constitutional DevelopmentTAGtradel contendodWCMWorld Constitutional Contendod ContendoTAGtradel contendodWCMWorld Constitution on DamsTACtradel contendodWCMWorld Constitutional Development on DamsTAGtradel contendodWCMWorld Constitutional Contendod Contendod ContendoTAGtradel contendodWCMWorld Constitutional Contendod ContendoTAGtradel contendodWCMWorld Constitution OrganizationTAGtradel contendod Contendo	SARS	severe acute respiratory syndrome	UNECE	*
SEAstrategic environmental assessmentOrganizationSEMEsimple empirical models for entrophicationLNFCCUnited Nations Framework Convention on Climate ChangeSESsocial-ecological systemUNIDUnited Nations Regional Organization (hypothetical body, in Scenario)SFMstatinable forest managementUNROUnited Nations Regional Organization (hypothetical body, in Scenario)SIMalid and developing statesUNROUNROUNROSIMsalo and standardUSAUSA Department of AgricultureSNMSpecies Narival Commission Scenarios (of the IPCC)USAValency organiz compoundSNMPspecies Narival Commission (of IUCN)VOCvalua vareTACtotal alwords eatherWECSWord Basines Council for Sustainable DevelopmentTARtotal alwords eatherWECSWord Commission and any organiz compoundTACtotal alwords eatherWECSWord Commission and any organizTAGtotal alwords eatherWECSWord Commission and any organizTAGtotal alword eatherWECSWord Commission and any organizTAGtrad cost methodWECSWord Commission and any organizationTAGtrad social endergement rightsWECSWord Commission and any organizTAGtrad alword validsWECSWord Commission and any organizTAGtrad social endergement rightsWEGPWord ComparationTAGtrad social endergement rightsWECSWord ComparationTAGtotal dis	SBSTTA			-
BackerChangeSESsocial-cological systemUNIDOUnited Nations Industrial Development OrganizationSFMsustainable forest managementUNROUnited Nations Regional Organization (hypothetical body, in Scenario)SIDSsuff minimum standardUNROUNP's Office to Combat Desertification and DroughtSOMsoli organic matterUSAIDU.S. Agency for International DevelopmentSRESSpecial Report on Emission Scenarios (of the IPCC)USDAU.S. Department of AgricultureSRCSpecies Survival Commission (of IUCN)VOCvolatile organic compoundSWAPsector-wide approachWWvirtual waterTACtotal allowable catchWBCSDWorld Commission on DamsTCtravel costWCCDWorld Commission on Environment and DevelopmentTBTtributylinWCDWorld Commission on Environment and DevelopmentTDRtravel cost methodWCMCWorld Commission on Environment and DevelopmentTDRtradsle development rightsWFPWorld Intellectual Property OrganizationTEKtradsloud solidsWIPOWorld Intellectual Property OrganizationTEKtradsloud solidsWIPOWorld Meteorological organizationTEKtradsloud solidsWIPOWorld Meteorological OrganizationTEKtradsloud solidsWIPOWorld Meteorological OrganizationTEKtradsloud solidsWIPWiter of fungiTEKtotal forcement Services Using Earth ObservatioWIPWiter of fungi <th>SEA</th> <th>strategic environmental assessment</th> <th>UNESCO</th> <th>·</th>	SEA	strategic environmental assessment	UNESCO	·
SESsocial-ecological systemUNIDOUnited Nations Industrial Development OrganizationSFMsustainable forest managementUNROUnited Nations Regional Organization (hypothetical body, in Scenario)SIDSsmall island developing statesUNSOUNDP's Office to Combat Desertification and DroughtSMMsoil organic matterUSAIDUS. Agency for International DevelopmentSRESSpecial Report on Emissions Scenarios (of the IPCC)USDAU.S. Department of AgricultureSRAPsector-wide approachVWvirtual waterTACtotal allowable catchWBCSDWorld Business Council for Sustainable DevelopmentTREtotal allowable catchWCCDWorld Commission on DansTCtravel cost methodWCCDWorld Commission on Environment and DevelopmentTDRtradable development rightsWFPWorld Health OrganizationTRIAtradable development rightsWFPWorld Health OrganizationTEKtraditional ecological knowledgeWTPWorld Health OrganizationTEKtraditional ecological knowledgeWTPWorld Metterological OrganizationTERtraditional ecological knowledgeWTPWither of fangiTERtotal alconomic valueWTPWorld Summit on Sustainable DevelopmentTERtotal fortifity rateWTAWither of fangiTERtotal forcement Services Using Earth ObservationWTPWorld Summit on Sustainable DevelopmentTERtotal fortifity rateWTAwither of fangi <t< th=""><th>SEME</th><th>simple empirical models for eutrophication</th><th>UNFCCC</th><th>United Nations Framework Convention on Climate</th></t<>	SEME	simple empirical models for eutrophication	UNFCCC	United Nations Framework Convention on Climate
SFMsustainable forest managementUNROUnited Nations Regional Organization (hypothetical body, in Scenario)SIDSsmall island developing statesUNROUNDP's Office to Combat Desertification and DroughtSMMsoil organic matterUSAIDU.S. Agency for International DevelopmentSRESSpecial Report on Emissions Scenarios (of the IPCC)USDAU.S. Department of AgricultureSREMSpecial Report on Emissions (of 1UCN)VOCvolatile organic compoundSWAPsector-wide approachVWvirtual waterTACtotal allowable catchWBCSDWorld Commission on DamsTFMtriburyltinWCDWorld Commission on DamsTCMtavel costWCCDWorld Commission on Environment and DevelopmentTRMtavel cost methodWCCDWorld Commission on Environment and DevelopmentTDStavel cost methodWCCDWorld Commission on Environment and DevelopmentTBMtavel cost methodWCDWorld Commission on Environment and DevelopmentTBMtavel cost methodWFPWorld Food ProgrammeTDStotal disolved solidsWIPOWorld Intelectual Property OrganizationTEKtavel construct unprest SextremWIPWinter Statile SextremTEKtavel foorement Services Using Earth ObservatioWTPWorld Summit on Sustainable DevelopmentTFMtotal acconomic valueWRAwither of fungiTEXtal factor productivitywithwither of fungiTFMtotal fortility rate <t< th=""><th>SES</th><th>social-ecological system</th><th></th><th>-</th></t<>	SES	social-ecological system		-
SDSsmall island developing statesbody, in Scenarios)SMSsife minimum standardUNSOUNDD's Office to Combat Desertification and DroughtSOMsoil organic matterUSAIDU.S. Agency for International DevelopmentSRESSpecial Report on Emissions Scenarios (of the IPCC)USDAU.S. Department of AgricultureSSCSpecies Survival Commission (of IUCN)VOCvolatile organic compoundSWAPsector-wide approachVWvirtual waterTACtotal allowable catchWBCSDWold Commission on DamsTCtravel costWCCDWold Commission on Environment and DevelopmentTPMtravel cost methodWCCDWold Conservation Monitoring Centre (of UNEP)TDRtradable development rightsWFPWold Food ProgrammeTEKtradisolved solidsWHOWold Intellectual Property OrganizationTEKtraditional ecological knowledgeWISPweighted index of social progressTEKtraditional ecological knowledgeWSDWold Meteorological OrganizationTESEOTrave Enforcement Services Using Earth ObservationWFFWindrawal-to-availability ratio (of water)TFMtotal factor productivitywtawithdrawal-to-availability ratio (of water)TFRtotal fortoll rateWTAWillingness to accept compensationTEKtotal factor productivitywtawithdrawal-to-availability ratio (of water)TFMtotal factor productivityWTAWillingness to accept compensationTFRtotal fac	SFM	sustainable forest management	UNIDO	1 0
SOMsoil organic matterUSAIDCHOP Contre to Contate Decembrational DevelopmentSRESSpecial Report on Emissions Scenarios (of the IPCC)USA DU.S. Department of AgricultureSRESSpecies Survival Commission (of IUCN)VOCvolatile organic compoundSWAPsector-wide approachVWvirtual waterTACtotal allowable catchWBCSDWorld Business Council for Sustainable DevelopmentTBTtributylinWCDWorld Commission on DamsTCtravel costWCEDWorld Commission on Environment and DevelopmentTDRtravel cost methodWCMWorld Conservation Monitoring Centre (of UNEP)TDRtradable development rightsWFPWorld Food ProgrammeTBKtradable development rightsWFPWorld Food ProgrammeTBKtraditional cological knowledgeWIPOWorld Health OrganizationTEKtraditional ecological knowledgeWIPOWorld Meteorological OrganizationTESOTreaty Enforcement Services Using Earth ObservationWFPWiter Poverty IndexTFAPtotal actoo productivitywrawithir avalasta-availability ratio (of water)TFRtotal factor productivityWTAwithirawalst-availability ratio (of water)TFR <th>SIDS</th> <th>small island developing states</th> <th>UNRO</th> <th></th>	SIDS	small island developing states	UNRO	
SREsSpecial Report on Emissions Scenarios (of the IPCC)USDAU.S. Department of AgricultureSSCSpecies Survival Commission (of IUCN)VOCvolatile organic compoundSWAPsector-wide approachVWvirtual waterTACtotal allowable catchWBCSDWorld Business Council for Sustainable DevelopmentTBTtributyltinWCDWorld Commission on DamsTCtravel costWCEDWorld Commission on Environment and DevelopmentTDRtravel cost methodWCMCWorld Conservation Monitoring Centre (of UNEP)TDRtradable development rightsWFPWorld Food ProgrammeTDStotal dissolved solidsWHOWorld Health OrganizationTEIAtransboundary environmental impact assessmentWIPOWorld Meteorological OrganizationTEKtraditional ecological knowledgeWISPWinter of fungiTESOTreaty Enforcement Services Using Earth ObservationWFPWinter of fungiTESOTreaty Enforcement Services Using Earth ObservationWRFWinter of fungiTESOTreaty Enforcement Services Using Earth ObservationWTAWinter of fungiTEAPtotal fertility rateWTAWinter of fungiTESOTreaty Enforcement Services Us	SMS	safe minimum standard	UNSO	UNDP's Office to Combat Desertification and Drought
SNCSpecies Survival Commission (of IUCN)VOCvolatile organic compoundSWAPsector-wide approachVWvirtual waterTACtotal allowable catchWBCSDWorld Business Council for Sustainable DevelopmentTBTtributyltinWCDWorld Commission on DamsTCtravel costWCEDWorld Commission on Environment and DevelopmentTCMtravel cost methodWCMCWorld Conservation Monitoring Centre (of UNEP)TDRtradable development rightsWFPWorld Food ProgrammeTDStotal dissolved solidsWHOWorld Health OrganizationTEIAtransboundary environmental impact assessmentWIPOWorld Meteorological OrganizationTEKtraditional ecological knowledgeWISPweighted index of social progressTEMterrestrial ecosystem modelWRFWorld Summit on Sustainable DevelopmentTEFtotal conomic valueWRFwhite rot fungiTEFtotal conomic valueWTAwitharwals-to-availability ratio (of water)TFRtotal for productivitywtawitharwals-to-availability ratio (of water)TFRtotal for productivityWTAwillingness to accept compensationTFRtotal factor productivityWTAWTATFRtotal factor productivityWTAWiTATFRtotal factor productivityWTAWitharwals-to-availability ratio (of water)TFRtotal factor productivityWTAWitharwals-to-availability ratio (of water)TFRtotal f	SOM	soil organic matter	USAID	U.S. Agency for International Development
SWAPsector-wide approachVWvittual waterTACtotal allowable catchWBCSDWorld Business Council for Sustainable DevelopmentTBTtributyltinWCDWorld Commission on DansTCtavel costWCCDWorld Commission on Environment and DevelopmentTCMtravel cost methodWCMWorld Conservation Monitoring Centre (of UNEP)TDRtradable development rightsWFPWorld Food ProgrammeTDStotal dissolved solidsWHOWorld Health OrganizationTEKtransboundary environmental impact assessmentWIPOWorld Meteorological progressTEKtraditional ecological knowledgeWISPweighted index of social progressTEKtraditional ecological knowledgeWFPWorld Meteorological OrganizationTEKtotal economic valueWRFwhite rot fungiTEFVtotal economic valueWRFwhite rot fungiTFAPTropical Forests Action PlanWSSDWorld Summit on Sustainable DevelopmentTFRtotal fictor productivitywtawithdrawals-to-availability ratio (of water)TFRtotal fictor productivityWTAwithdrawals-to-availability ratio (of water)TFRtotal fictor productivityWTAWiTATFRtotal fictor and knowledgeWTAWither Assessment ProgrammeTFRtotal fictinal knowledgeWTAWither Assessment ProgrammeTFRtotal fictinal knowledgeWTAWorld Wither Assessment ProgrammeTFRtotal instinum dial	SRES	Special Report on Emissions Scenarios (of the IPCC)	USDA	U.S. Department of Agriculture
TACtotal allowable catchWBCSDWorld Business Council for Sustainable DevelopmentTBTtributyltinWCDWorld Commission on DamsTCtravel costWCEDWorld Commission on Environment and DevelopmentTCMtravel cost methodWCMCWorld Conservation Monitoring Centre (of UNEP)TDRtradable development rightsWFPWorld Food ProgrammeTDStotal dissolved solidsWHOWorld Health OrganizationTEKtransboundary environmental impact assessmentWIPOWorld Health OrganizationTEKtraditional ecological knowledgeWISPweighted index of social progressTEMtransboundary environmental impact assessmentWIPOWorld Meteorological OrganizationTEKtraditional ecological knowledgeWRFweighted index of social progressTEMtransboundary environmental impact assessmentWIPOWorld Meteorological OrganizationTEKtraditional ecological knowledgeWRFweighted index of social progressTEMtraditional ecological knowledgeWRFwither or fungiTEVtotal conomic valueWRFwither or fungiTFAPTropical Forests Action PlanWSSDWorld Summit on Sustainable DevelopmentTFRtotal factor productivitywtawithdrawals-to-availability ratio (of water)TFRtotal factor productivityWTAwithdrawals-to-availability ratio (of water)TFRtotal factor productivityWTAwithdrawals-to-availability ratio (of water)TFR </th <th>SSC</th> <th>Species Survival Commission (of IUCN)</th> <th>voc</th> <th>volatile organic compound</th>	SSC	Species Survival Commission (of IUCN)	voc	volatile organic compound
TBTtributylinWCDWorld Districts Count for distantatic DevelopmentTCtravel costWCDWorld Commission on DamsTCMtravel cost methodWCMWorld Conservation Monitoring Centre (of UNEP)TDRtradable development rightsWFPWorld Food ProgrammeTDStotal dissolved solidsWHOWorld Health OrganizationTEIAtransboundary environmental impact assessmentWIPOWorld Intellectual Property OrganizationTEKtraditional ecological knowledgeWISPweighted index of social progressTEMterrestrial ecosystem modelWMOWorld Meteorological OrganizationTESEOTreaty Enforcement Services Using Earth ObservationWPIWater Poverty IndexTEVtotal economic valueWRFwhite rot fungiTFAPTropical Forests Action PlanWSSDWorld Summit on Sustainable DevelopmentTFRtotal factor productivitywtawithingness to accept compensationTFRtotal factor grams)WTOWorld Trade OrganizationTFRteragram (10 ¹⁰ grams)WTOWorld Trade OrganizationTFRtotal factor grams)WTOWorld Summit on Sustainable DevelopmentTFRtotal factor productivitywtawithingness to accept compensationTFRtotal factor productivityWTAWither Millingness to payTFRtotal maximum dialy loadWTAPWorld Water Assessment ProgrammeTGMtotal maximum dialy loadWWAPWorld Wither Europensation<	SWAP	sector-wide approach	VW	virtual water
TCtravel costWCEDWorld Commission on Environment and DevelopmentTCMtravel cost methodWCMCWorld Conservation Monitoring Centre (of UNEP)TDRtradable development rightsWFPWorld Food ProgrammeTDStotal dissolved solidsWHOWorld Health OrganizationTEIAtransboundary environmental impact assessmentWIPOWorld Intellectual Property OrganizationTEKtraditional ecological knowledgeWISPweighted index of social progressTEMterrestrial ecosystem modelWMOWorld Meteorological OrganizationTESEOTeaty Enforcement Services Using Earth ObservationWPIWater Poverty IndexTEVtotal economic valueWRFwhite rot fungiTFAPTropical Forests Action PlanWSDWorld Summit on Sustainable DevelopmentTFRtotal factor productivitywtawithdrawals-to-availability ratio (of water)TRtotal forengrams)WTOWorld Trade OrganizationTRtraditional knowledgeWTPWorld Trade OrganizationTRtraditional knowledgeWTPwithdrawals-to-availability ratio (of water)TRtraditional knowledgeWTPWorld World Trade OrganizationTRtotal naximum daily loadWKPWorld World World World World OrganizationTRDtotal naximum daily loadWTPWithingness to accept compensationTRtotal account of trestsWTPWorld World	TAC	total allowable catch	WBCSD	World Business Council for Sustainable Development
TCMtravel cost methodWCMCWorld Commission on Environment and peetedpricticTDRtravel cost methodWCMCWorld Conservation Monitoring Centre (of UNEP)TDRtradable development rightsWFPWorld Food ProgrammeTDStotal dissolved solidsWHOWorld Health OrganizationTEIAtransboundary environmental impact assessmentWIPOWorld Intellectual Property OrganizationTEKtraditional ecological knowledgeWISPweighted index of social progressTEMterrestrial ecosystem modelWMOWorld Meteorological OrganizationTESEOTreaty Enforcement Services Using Earth ObservationWPIWater Poverty IndexTEVtotal economic valueWRFwhite rot fungiTFAPTropical Forests Action PlanWSSDWorld Summit on Sustainable DevelopmentTFRtotal factor productivitywtawithdrawals-to-availability ratio (of water)TRtotal factor grams)WTOWorld Trade OrganizationTRtraditional knowledgeWTPwillingness to payTMDLtotal maximum daily loadWWAPWorld Water Assessment ProgrammeTOFtrees outside of forestsWWFWorld Water Assessment Programme	TBT	tributyltin	WCD	World Commission on Dams
TDRtradable development rightsWFPWorld Food ProgrammeTDStotal dissolved solidsWHOWorld Health OrganizationTEIAtransboundary environmental impact assessmentWIPOWorld Intellectual Property OrganizationTEKtraditional ecological knowledgeWISPweighted index of social progressTEMterrestrial ecosystem modelWMOWorld Meteorological OrganizationTESEOTreaty Enforcement Services Using Earth ObservationWPIWater Poverty IndexTEVtotal economic valueWRFwhite rot fungiTFAPTropical Forests Action PlanWSSDWorld Summit on Sustainable DevelopmentTFRtotal factor productivitywtawithdrawals-to-availability ratio (of water)TFRtotal fertility rateWTAwillingness to accept compensationTKtraditional knowledgeWTPwillingness to payTMDLtotal maximum daily loadWWAPWorld Water Assessment Programme	тс	travel cost	WCED	World Commission on Environment and Development
TDStotal dissolved solidsWHOWorld Health OrganizationTEIAtransboundary environmental impact assessmentWIPOWorld Intellectual Property OrganizationTEKtraditional ecological knowledgeWISPweighted index of social progressTEMterrestrial ecosystem modelWMOWorld Meteorological OrganizationTESEOTreaty Enforcement Services Using Earth ObservationWPIWater Poverty IndexTEVtotal economic valueWRFwhite rot fungiTFAPTropical Forests Action PlanWSSDWorld Summit on Sustainable DevelopmentTFRtotal factor productivitywtawithdrawals-to-availability ratio (of water)TFRtotal factor grams)WTOWorld Trade OrganizationTKtraditional knowledgeWTPwillingness to accept compensationTKtotal factor forestsWTPWorld Trade OrganizationTFRtotal factor grams)WTPWorld Trade OrganizationTFRteragram (10 ¹² grams)WTPwillingness to accept compensationTKtraditional knowledgeWTPWorld Trade OrganizationTKtraditional knowledgeWTPWorld Water Assessment ProgrammeTMDLtotal maximum daily loadWWAFWorld Wiele Fund for Nature	ТСМ	travel cost method	WCMC	World Conservation Monitoring Centre (of UNEP)
TEIAWithoWorld Intallit OrganizationTEIAtransboundary environmental impact assessmentWIPOWorld Intellectual Property OrganizationTEKtraditional ecological knowledgeWISPweighted index of social progressTEMterrestrial ecosystem modelWMOWorld Meteorological OrganizationTESEOTreaty Enforcement Services Using Earth ObservationWPIWater Poverty IndexTEVtotal economic valueWRFwhite rot fungiTFAPTropical Forests Action PlanWSSDWorld Summit on Sustainable DevelopmentTFRtotal factor productivitywtawithdrawals-to-availability ratio (of water)TFRtotal factor ground using terragementWTAwillingness to accept compensationTFRtotal factor grams)WTOWorld Trade OrganizationTKtraditional knowledgeWTPwillingness to payTMDLtotal maximum daily loadWWAPWorld Water Assessment ProgrammeTOFtrees outside of forestsWWFWorld Wide Fund for Nature	TDR	tradable development rights	WFP	World Food Programme
TEKtraditional ecological knowledgeWISPweighted index of social progressTEMterrestrial ecosystem modelWMOWorld Meteorological OrganizationTESEOTreaty Enforcement Services Using Earth ObservationWPIWater Poverty IndexTEVtotal economic valueWRFwhite rot fungiTFAPTropical Forests Action PlanWSSDWorld Summit on Sustainable DevelopmentTFRtotal factor productivitywtawitingress to accept compensationTgtotal fertility rateWTOWorld Trade OrganizationTKtraditional knowledgeWTPwillingness to payTMDLtotal maximum daily loadWWAPWorld Wird Wirde Fund for Nature	TDS	total dissolved solids	WHO	World Health Organization
TEMterrestrial ecosystem modelWMOWorld Meteorological OrganizationTESEOTreaty Enforcement Services Using Earth ObservationWPIWater Poverty IndexTEVtotal economic valueWRFwhite rot fungiTFAPTropical Forests Action PlanWSSDWorld Summit on Sustainable DevelopmentTFPtotal factor productivitywtawithdrawals-to-availability ratio (of water)TFRtotal factor ground controlWTAwillingness to accept compensationTgteragram (10 ¹² grams)WTOWorld Trade OrganizationTMDLtotal maximum daily loadWWAPWorld Water Assessment ProgrammeTOFtes outside of forestsWWAPWorld Wide Fund for Nature	TEIA	transboundary environmental impact assessment	WIPO	World Intellectual Property Organization
TESEOTreaty Enforcement Services Using Earth ObservationWPIWater Poverty IndexTEVtotal economic valueWRFwhite rot fungiTFAPTropical Forests Action PlanWSSDWorld Summit on Sustainable DevelopmentTFPtotal factor productivitywtawithdrawals-to-availability ratio (of water)TFRtotal factor groductivityWTAwillingness to accept compensationTgteragram (10 ¹² grams)WTOWorld Trade OrganizationTKtaditional knowledgeWTPwillingness to payTMDLtotal maximum daily loadWWAPWorld Water Assessment ProgrammeTOFtees outside of forestsWWFWorld Wide Fund for Nature	ТЕК	traditional ecological knowledge	WISP	weighted index of social progress
TEVtotal economic valueWRFwhite rot fungiTFAPTropical Forests Action PlanWSSDWorld Summit on Sustainable DevelopmentTFPtotal factor productivitywtawithdrawals-to-availability ratio (of water)TFRtotal fertility rateWTAwillingness to accept compensationTgteragram (10 ¹² grams)WTOWorld Trade OrganizationTKtaditional knowledgeWTPwillingness to payTMDLtotal maximum daily loadWWAPWorld Water Assessment ProgrammeTOFtees outside of forestsWWFWorld Wide Fund for Nature	TEM	terrestrial ecosystem model	WMO	World Meteorological Organization
TFAPTropical Forests Action PlanWSSDWorld Summit on Sustainable DevelopmentTFPtotal factor productivitywtawithdrawals-to-availability ratio (of water)TFRtotal fertility rateWTAwillingness to accept compensationTgteragram (10 ¹² grams)WTOWorld Trade OrganizationTKtraditional knowledgeWTPwillingness to payTMDLtotal maximum daily loadWWAPWorld Water Assessment ProgrammeTOFtrees outside of forestsWWFWorld Wide Fund for Nature	TESEO	Treaty Enforcement Services Using Earth Observation	WPI	Water Poverty Index
TFPtotal factor productivitywtawithdrawals-to-availability ratio (of water)TFRtotal fertility rateWTAwillingness to accept compensationTgteragram (10 ¹² grams)WTOWorld Trade OrganizationTKtraditional knowledgeWTPwillingness to payTMDLtotal maximum daily loadWWAPWorld Water Assessment ProgrammeTOFtrees outside of forestsWWFWorld Wide Fund for Nature	TEV	total economic value	WRF	white rot fungi
TFRtotal fertility rateWTAwillingness to accept compensationTgteragram (1012 grams)WTOWorld Trade OrganizationTKtraditional knowledgeWTPwillingness to payTMDLtotal maximum daily loadWWAPWorld Water Assessment ProgrammeTOFtrees outside of forestsWWFWorld Wide Fund for Nature	TFAP	Tropical Forests Action Plan	WSSD	World Summit on Sustainable Development
Tgteragram (1012 grams)WTOWorld Trade OrganizationTKtraditional knowledgeWTPwillingness to payTMDLtotal maximum daily loadWWAPWorld Water Assessment ProgrammeTOFtrees outside of forestsWWFWorld Wide Fund for Nature	TFP	total factor productivity	wta	withdrawals-to-availability ratio (of water)
TKtraditional knowledgeWTPwillingness to payTMDLtotal maximum daily loadWWAPWorld Water Assessment ProgrammeTOFtrees outside of forestsWWFWorld Wide Fund for Nature	TFR	total fertility rate	WTA	willingness to accept compensation
TMDLtotal maximum daily loadWWAPWorld Water Assessment ProgrammeTOFtrees outside of forestsWWFWorld Wide Fund for Nature	Tg	teragram (10 ¹² grams)	WTO	World Trade Organization
TOF trees outside of forests WWF World Wide Fund for Nature	ТК	traditional knowledge	WTP	willingness to pay
	TMDL	total maximum daily load	WWAP	World Water Assessment Programme
TRIPS Trade-Related Aspects of Intellectual Property Rights WWV World Water Vision	TOF	trees outside of forests	WWF	World Wide Fund for Nature
	TRIPS	Trade-Related Aspects of Intellectual Property Rights	WWV	World Water Vision

Appendix D Glossary

Abatement cost: See Marginal abatement cost.

Abundance: The total number of individuals of a taxon or taxa in an area, population, or community. Relative abundance refers to the total number of individuals of one taxon compared with the total number of individuals of all other taxa in an area, volume, or community.

Active adaptive management: See Adaptive management.

- **Adaptation:** Adjustment in natural or human systems to a new or changing environment. Various types of adaptation can be distinguished, including anticipatory and reactive adaptation, private and public adaptation, and autonomous and planned adaptation.
- Adaptive capacity: The general ability of institutions, systems, and individuals to adjust to potential damage, to take advantage of opportunities, or to cope with the consequences.
- Adaptive management: A systematic process for continually improving management policies and practices by learning from the outcomes of previously employed policies and practices. In active adaptive management, management is treated as a deliberate experiment for purposes of learning.
- Afforestation: Planting of forests on land that has historically not contained forests. (Compare *Reforestation*.)
- **Agrobiodiversity:** The diversity of plants, insects, and soil biota found in cultivated systems.
- Agroforestry systems: Mixed systems of crops and trees providing wood, non-wood forest products, food, fuel, fodder, and shelter.
- **Albedo:** A measure of the degree to which a surface or object reflects solar radiation.
- Alien species: Species introduced outside its normal distribution.
- Alien invasive species: See Invasive alien species.
- **Aquaculture:** Breeding and rearing of fish, shellfish, or plants in ponds, enclosures, or other forms of confinement in fresh or marine waters for the direct harvest of the product.
- **Benefits transfer approach:** Economic valuation approach in which estimates obtained (by whatever method) in one context are used to estimate values in a different context.
- **Binding constraints:** Political, social, economic, institutional, or ecological factors that rule out a particular response.
- **Biodiversity** (a contraction of biological diversity): The variability among living organisms from all sources, including terrestrial, marine, and other aquatic ecosystems and the ecological complexes of which they are part. Biodiversity includes diversity within species, between species, and between ecosystems.
- **Biodiversity regulation:** The regulation of ecosystem processes and services by the different components of biodiversity.
- **Biogeographic realm:** A large spatial region, within which ecosystems share a broadly similar biota. Eight terrestrial biogeographic realms are typically recognized, corresponding roughly to continents (e.g., Afrotropical realm).

Biological diversity: See Biodiversity.

- **Biomass:** The mass of tissues in living organisms in a population, ecosystem, or spatial unit.
- **Biome:** The largest unit of ecological classification that is convenient to recognize below the entire globe. Terrestrial biomes are typically based on dominant vegetation structure (e.g., forest, grassland). Ecosystems within a biome function in a broadly similar way, although

they may have very different species composition. For example, all forests share certain properties regarding nutrient cycling, disturbance, and biomass that are different from the properties of grasslands. Marine biomes are typically based on biogeochemical properties. The WWF biome classification is used in the MA.

- **Bioprospecting:** The exploration of biodiversity for genetic and biochemical resources of social or commercial value.
- **Biotechnology:** Any technological application that uses biological systems, living organisms, or derivatives thereof to make or modify products or processes for specific use.
- **Biotic homogenization:** Process by which the differences between biotic communities in different areas are on average reduced.
- **Blueprint approaches:** Approaches that are designed to be applicable in a wider set of circumstances and that are not context-specific or sensitive to local conditions.
- **Boundary organizations:** Public or private organizations that synthesize and translate scientific research and explore its policy implications to help bridge the gap between science and decision-making.
- **Bridging organizations:** Organizations that facilitate, and offer an arena for, stakeholder collaboration, trust-building, and conflict resolution.
- **Capability:** The combinations of doings and beings from which people can choose to lead the kind of life they value. Basic capability is the capability to meet a basic need.

Capacity building: A process of strengthening or developing human resources, institutions, organizations, or networks. Also referred to as capacity development or capacity enhancement.

Capital value (of an ecosystem): The present value of the stream of ecosystem services that an ecosystem will generate under a particular management or institutional regime.

Capture fisheries: See Fishery.

Carbon sequestration: The process of increasing the carbon content of a reservoir other than the atmosphere.

Cascading interaction: See Trophic cascade.

- **Catch:** The number or weight of all fish caught by fishing operations, whether the fish are landed or not.
- **Coastal system:** Systems containing terrestrial areas dominated by ocean influences of tides and marine aerosols, plus nearshore marine areas. The inland extent of coastal ecosystems is the line where landbased influences dominate, up to a maximum of 100 kilometers from the coastline or 100-meter elevation (whichever is closer to the sea), and the outward extent is the 50-meter-depth contour. See also *System*.
- **Collaborative (or joint) forest management:** Community-based management of forests, where resource tenure by local communities is secured.
- **Common pool resource:** A valued natural or human-made resource or facility in which one person's use subtracts from another's use and where it is often necessary but difficult to exclude potential users from the resource. (Compare *Common property resource*.)
- **Common property management system:** The institutions (i.e., sets of rules) that define and regulate the use rights for common pool resources. Not the same as an open access system.

Common property resource: A good or service shared by a welldefined community. (Compare *Common pool resource*.) **Community (ecological):** An assemblage of species occurring in the same space or time, often linked by biotic interactions such as competition or predation.

- **Community (human, local):** A collection of human beings who have something in common. A local community is a fairly small group of people who share a common place of residence and a set of institutions based on this fact, but the word 'community' is also used to refer to larger collections of people who have something else in common (e.g., national community, donor community).
- **Condition of an ecosystem:** The capacity of an ecosystem to yield services, relative to its potential capacity.

Condition of an ecosystem service: The capacity of an ecosystem service to yield benefits to people, relative to its potential capacity.

Constituents of well-being: The experiential aspects of well-being, such as health, happiness, and freedom to be and do, and, more broadly, basic liberties.

- **Consumptive use:** The reduction in the quantity or quality of a good available for other users due to consumption.
- **Contingent valuation:** Economic valuation technique based on a survey of how much respondents would be willing to pay for specified benefits.
- **Core dataset:** Data sets designated to have wide potential application throughout the Millennium Ecosystem Assessment process. They include land use, land cover, climate, and population data sets.

Cost-benefit analysis: A technique designed to determine the feasibility of a project or plan by quantifying its costs and benefits.

- **Cost-effectiveness analysis:** Analysis to identify the least cost option that meets a particular goal.
- **Critically endangered species:** Species that face an extremely high risk of extinction in the wild. See also *Threatened species*.
- **Cross-scale feedback:** A process in which effects of some action are transmitted from a smaller spatial extent to a larger one, or vice versa. For example, a global policy may constrain the flexibility of a local region to use certain response options to environmental change, or a local agricultural pest outbreak may affect regional food supply.
- **Cultivar** (a contraction of cultivated variety): A variety of a plant developed from a natural species and maintained under cultivation.

Cultivated system: Areas of landscape or seascape actively managed for the production of food, feed, fiber, or biofuels.

Cultural landscape: See Landscape.

- **Cultural services:** The nonmaterial benefits people obtain from ecosystems through spiritual enrichment, cognitive development, reflection, recreation, and aesthetic experience, including, e.g., knowledge systems, social relations, and aesthetic values.
- **Decision analytical framework:** A coherent set of concepts and procedures aimed at synthesizing available information to help policy-makers assess consequences of various decision options. DAFs organize the relevant information in a suitable framework, apply decision criteria (both based on some paradigms or theories), and thus identify options that are better than others under the assumptions characterizing the analytical framework and the application at hand.
- **Decision-maker:** A person whose decisions, and the actions that follow from them, can influence a condition, process, or issue under consideration.

Decomposition: The ecological process carried out primarily by microbes that leads to a transformation of dead organic matter into inorganic mater.

Deforestation: Conversion of forest to non-forest.

- **Degradation of an ecosystem service:** For *provisioning services*, decreased production of the service through changes in area over which the services is provided, or decreased production per unit area. For *regulating* and *supporting services*, a reduction in the benefits obtained from the service, either through a change in the service or through human pressures on the service exceeding its limits. For *cultural services*, a change in the ecosystem features that decreases the cultural benefits provided by the ecosystem.
- **Degradation of ecosystems:** A persistent reduction in the capacity to provide ecosystem services.

Desertification: land degradation in drylands resulting from various factors, including climatic variations and human activities.

Determinants of well-being: Inputs into the production of wellbeing, such as food, clothing, potable water, and access to knowledge and information.

- **Direct use value** (of ecosystems): The benefits derived from the services provided by an ecosystem that are used directly by an economic agent. These include consumptive uses (e.g., harvesting goods) and nonconsumptive uses (e.g., enjoyment of scenic beauty). Agents are often physically present in an ecosystem to receive direct use value. (Compare *Indirect use value*.)
- **Disability-adjusted life years:** The sum of years of life lost due to premature death and illness, taking into account the age of death compared with natural life expectancy and the number of years of life lived with a disability. The measure of number of years lived with the disability considers the duration of the disease, weighted by a measure of the severity of the disease.
- **Diversity:** The variety and relative abundance of different entities in a sample.
- **Driver:** Any natural or human-induced factor that directly or indirectly causes a change in an ecosystem.
- **Driver, direct:** A driver that unequivocally influences ecosystem processes and can therefore be identified and measured to differing degrees of accuracy. (Compare *Driver, indirect.*)
- **Driver, endogenous:** A driver whose magnitude can be influenced by the decision-maker. Whether a driver is exogenous or endogenous depends on the organizational scale. Some drivers (e.g., prices) are exogenous to a decision-maker at one level (a farmer) but endogenous at other levels (the nation-state). (Compare *Driver, exogenous.*)
- **Driver, exogenous:** A driver that cannot be altered by the decisionmaker. (Compare *Driver, endogenous.*)

Driver, indirect: A driver that operates by altering the level or rate of change of one or more direct drivers. (Compare *Driver, direct.*)Drylands: See *Dryland system*.

Dryland system: Areas characterized by lack of water, which constrains the two major interlinked services of the system: primary production and nutrient cycling. Four dryland subtypes are widely recognized: dry sub-humid, semiarid, arid, and hyperarid, showing an increasing level of aridity or moisture deficit. See also *System*.

Ecological character: See *Ecosystem properties*. **Ecological degradation:** See *Degradation of ecosystems*.

- **Ecological footprint:** An index of the area of productive land and aquatic ecosystems required to produce the resources used and to assimilate the wastes produced by a defined population at a specified material standard of living, wherever on Earth that land may be located.
- **Ecological security:** A condition of ecological safety that ensures access to a sustainable flow of provisioning, regulating, and cultural services needed by local communities to meet their basic capabilities.
- **Ecological surprises:** unexpected—and often disproportionately large—consequence of changes in the abiotic (e.g., climate, disturbance) or biotic (e.g., invasions, pathogens) environment.
- **Ecosystem:** A dynamic complex of plant, animal, and microorganism communities and their non-living environment interacting as a functional unit.
- **Ecosystem approach:** A strategy for the integrated management of land, water, and living resources that promotes conservation and sustainable use. An ecosystem approach is based on the application of appropriate scientific methods focused on levels of biological organization, which encompass the essential structure, processes, functions, and interactions among organisms and their environment. It recognizes that humans, with their cultural diversity, are an integral component of many ecosystems.
- **Ecosystem assessment:** A social process through which the findings of science concerning the causes of ecosystem change, their consequences for human well-being, and management and policy options are brought to bear on the needs of decision-makers.
- **Ecosystem boundary:** The spatial delimitation of an ecosystem, typically based on discontinuities in the distribution of organisms, the biophysical environment (soil types, drainage basins, depth in a

water body), and spatial interactions (home ranges, migration patterns, fluxes of matter).

Ecosystem change: Any variation in the state, outputs, or structure of an ecosystem.

Ecosystem function: See *Ecosystem process*.

Ecosystem interactions: Exchanges of materials, energy, and information within and among ecosystems.

Ecosystem management: An approach to maintaining or restoring the composition, structure, function, and delivery of services of natural and modified ecosystems for the goal of achieving sustainability. It is based on an adaptive, collaboratively developed vision of desired future conditions that integrates ecological, socioeconomic, and institutional perspectives, applied within a geographic framework, and defined primarily by natural ecological boundaries.

- **Ecosystem process:** An intrinsic ecosystem characteristic whereby an ecosystem maintains its integrity. Ecosystem processes include de-composition, production, nutrient cycling, and fluxes of nutrients and energy.
- **Ecosystem properties:** The size, biodiversity, stability, degree of organization, internal exchanges of materials, energy, and information among different pools, and other properties that characterize an ecosystem. Includes ecosystem functions and processes.

Ecosystem resilience: See Resilience.

Ecosystem resistance: See *Resistance*.

- Ecosystem robustness: See Ecosystem stability.
- **Ecosystem services:** The benefits people obtain from ecosystems. These include *provisioning services* such as food and water; *regulating services* such as flood and disease control; *cultural services* such as spiritual, recreational, and cultural benefits; and *supporting services* such as nutrient cycling that maintain the conditions for life on Earth. The concept "ecosystem goods and services" is synonymous with ecosystem services.
- **Ecosystem stability** (or ecosystem robustness): A description of the dynamic properties of an ecosystem. An ecosystem is considered stable or robust if it returns to its original state after a perturbation, exhibits low temporal variability, or does not change dramatically in the face of a perturbation.
- **Elasticity:** A measure of responsiveness of one variable to a change in another, usually defined in terms of percentage change. For example, own-price elasticity of demand is the percentage change in the quantity demanded of a good for a 1% change in the price of that good. Other common elasticity measures include supply and income elasticity.
- **Emergent disease:** Diseases that have recently increased in incidence, impact, or geographic range; that are caused by pathogens that have recently evolved; that are newly discovered; or that have recently changed their clinical presentation.
- **Emergent property:** A phenomenon that is not evident in the constituent parts of a system but that appears when they interact in the system as a whole.
- **Enabling conditions:** Critical preconditions for success of responses, including political, institutional, social, economic, and ecological factors.
- **Endangered species:** Species that face a very high risk of extinction in the wild. See also *Threatened species*.
- **Endemic (in ecology):** A species or higher taxonomic unit found only within a specific area.
- **Endemic (in health):** The constant presence of a disease or infectious agent within a given geographic area or population group; may also refer to the usual prevalence of a given disease within such area or group.
- **Endemism:** The fraction of species that is endemic relative to the total number of species found in a specific area.

Epistemology: The theory of knowledge, or a "way of knowing."

Equity: Fairness of rights, distribution, and access. Depending on context, this can refer to resources, services, or power.

- **Eutrophication:** The increase in additions of nutrients to freshwater or marine systems, which leads to increases in plant growth and often to undesirable changes in ecosystem structure and function.
- Evapotranspiration: See Transpiration.

Existence value: The value that individuals place on knowing that a resource exists, even if they never use that resource (also sometimes known as conservation value or passive use value).

Exotic species: See Alien species.

- **Externality:** A consequence of an action that affects someone other than the agent undertaking that action and for which the agent is neither compensated nor penalized through the markets. Externalities can be positive or negative.
- **Feedback:** See Negative feedback, Positive feedback, and Cross-scale feedback.

Fishery: A particular kind of fishing activity, e.g., a trawl fishery, or a particular species targeted, e.g., a cod fishery or salmon fishery. **Fish stock:** See *Stock*.

Fixed nitrogen: See *Reactive nitrogen*.

- Flyway: Areas of the world used by migratory birds in moving between breeding and wintering grounds.
- **Forest systems:** Systems in which trees are the predominant life forms. Statistics reported in this assessment are based on areas that are dominated by trees (perennial woody plants taller than five meters at maturity), where the tree crown cover exceeds 10%, and where the area is more than 0.5 hectares. "Open forests" have a canopy cover between 10% and 40%, and "closed forests" a canopy cover of more than 40%. "Fragmented forests" refer to mosaics of forest patches and non-forest land. See also *System*.
- **Freedom:** The range of options a person has in deciding the kind of life to lead.
- **Functional diversity:** The value, range, and relative abundance of traits present in the organisms in an ecological community.
- **Functional redundancy** (= functional compensation): A characteristic of ecosystems in which more than one species in the system can carry out a particular process. Redundancy may be total or partial—that is, a species may not be able to completely replace the other species or it may compensate only some of the processes in which the other species are involved.
- **Functional types** (= functional groups = guilds): Groups of organisms that respond to the environment or affect ecosystem processes in a similar way. Examples of plant functional types include nitrogen-fixer versus non-fixer, stress-tolerant versus ruderal versus competitor, resprouter versus seeder, deciduous versus evergreen. Examples of animal functional types include granivorous versus fleshy-fruit eater, nocturnal versus diurnal predator, browser versus grazer.
- **Geographic information system:** A computerized system organizing data sets through a geographical referencing of all data included in its collections.
- **Globalization:** The increasing integration of economies and societies around the world, particularly through trade and financial flows, and the transfer of culture and technology.

Global scale: The geographical realm encompassing all of Earth.

- **Governance:** The process of regulating human behavior in accordance with shared objectives. The term includes both governmental and nongovernmental mechanisms.
- **Health, human:** A state of complete physical, mental, and social wellbeing and not merely the absence of disease or infirmity. The health of a whole community or population is reflected in measurements of disease incidence and prevalence, age-specific death rates, and life expectancy.

High seas: The area outside of national jurisdiction, i.e., beyond each nation's Exclusive Economic Zone or other territorial waters.

Human well-being: See Well-being.

- Income poverty: See Poverty.
- **Indicator:** Information based on measured data used to represent a particular attribute, characteristic, or property of a system.
- **Indigenous knowledge** (or local knowledge): The knowledge that is unique to a given culture or society.
- **Indirect interaction:** Those interactions among species in which a species, through direct interaction with another species or modification of resources, alters the abundance of a third species with which it is not directly interacting. Indirect interactions can be trophic or nontrophic in nature.

546 Ecosystems and Human Well-being: Scenarios

- **Indirect use value:** The benefits derived from the goods and services provided by an ecosystem that are used indirectly by an economic agent. For example, an agent at some distance from an ecosystem may derive benefits from drinking water that has been purified as it passed through the ecosystem. (Compare *Direct use value*.)
- **Infant mortality rate:** Number of deaths of infants aged 0–12 months divided by the number of live births.
- **Inland water systems:** Permanent water bodies other than salt-water systems on the coast, seas and oceans. Includes rivers, lakes, reservoirs wetlands and inland saline lakes and marshes. See also *System*.
- **Institutions:** The rules that guide how people within societies live, work, and interact with each other. Formal institutions are written or codified rules. Examples of formal institutions would be the constitution, the judiciary laws, the organized market, and property rights. Informal institutions are rules governed by social and behavioral norms of the society, family, or community. Also referred to as organizations.
- **Integrated coastal zone management:** Approaches that integrate economic, social, and ecological perspectives for the management of coastal resources and areas.
- **Integrated conservation and development projects:** Initiatives that aim to link biodiversity conservation and development.
- **Integrated pest management:** Any practices that attempt to capitalize on natural processes that reduce pest abundance. Sometimes used to refer to monitoring programs where farmers apply pesticides to improve economic efficiency (reducing application rates and improving profitability).
- **Integrated responses:** Responses that address degradation of ecosystem services across a number of systems simultaneously or that also explicitly include objectives to enhance human well-being.
- **Integrated river basin management:** Integration of water planning and management with environmental, social, and economic development concerns, with an explicit objective of improving human welfare.
- Interventions: See Responses.
- **Intrinsic value:** The value of someone or something in and for itself, irrespective of its utility for people.
- **Invasibility:** Intrinsic susceptibility of an ecosystem to be invaded by an alien species.
- **Invasive alien species:** An alien species whose establishment and spread modifies ecosystems, habitats, or species.
- **Irreversibility:** The quality of being impossible or difficult to return to, or to restore to, a former condition. See also *Option value, Precautionary principle, Resilience, and Threshold.*
- **Island systems:** Lands isolated by surrounding water, with a high proportion of coast to hinterland. The degree of isolation from the mainland in both natural and social aspects is accounted by the *isola effect*. See also *System*.
- **Isola effect:** Environmental issues that are unique to island systems. This uniqueness takes into account the physical seclusion of islands as isolated pieces of land exposed to marine or climatic disturbances with a more limited access to space, products, and services when compared with most continental areas, but also includes subjective issues such as the perceptions and attitudes of islanders themselves.
- **Keystone species:** A species whose impact on the community is disproportionately large relative to its abundance. Effects can be produced by consumption (trophic interactions), competition, mutualism, dispersal, pollination, disease, or habitat modification (nontrophic interactions).
- **Land cover:** The physical coverage of land, usually expressed in terms of vegetation cover or lack of it. Related to, but not synonymous with, *land use*.
- **Landscape:** An area of land that contains a mosaic of ecosystems, including human-dominated ecosystems. The term cultural landscape is often used when referring to landscapes containing significant human populations or in which there has been significant human influence on the land.
- Landscape unit: A portion of relatively homogenous land cover within the local-to-regional landscape.

- **Land use:** The human use of a piece of land for a certain purpose (such as irrigated agriculture or recreation). Influenced by, but not synon-ymous with, *land cover*.
- **Length of growing period:** The total number of days in a year during which rainfall exceeds one half of potential evapotranspiration. For boreal and temperate zone, growing season is usually defined as a number of days with the average daily temperature that exceeds a definite threshold, such as 10° Celsius.

Local knowledge: See Indigenous knowledge.

- **Mainstreaming:** Incorporating a specific concern, e.g. sustainable use of ecosystems, into policies and actions.
- **Malnutrition:** A state of bad nourishment. Malnutrition refers both to undernutrition and overnutrition, as well as to conditions arising from dietary imbalances leading to diet-related noncommunicable diseases.
- **Marginal abatement cost:** The cost of abating an incremental unit of, for instance, a pollutant.
- **Marine system:** Marine waters from the low-water mark to the high seas that support marine capture fisheries, as well as deepwater (>50 meters) habitats. Four sub-divisions (marine biomes) are recognized: the coastal boundary zone; trade-winds; westerlies; and polar.
- **Market-based instruments:** Mechanisms that create a market for ecosystem services in order to improving the efficiency in the way the service is used. The term is used for mechanisms that create new markets, but also for responses such as taxes, subsidies, or regulations that affect existing markets.
- **Market failure:** The inability of a market to capture the correct values of ecosystem services.
- **Mitigation:** An anthropogenic intervention to reduce negative or unsustainable uses of ecosystems or to enhance sustainable practices.
- **Mountain system:** High-altitude (greater than 2,500 meters) areas and steep mid-altitude (1,000 meters at the equator, decreasing to sea level where alpine life zones meet polar life zones at high latitudes) areas, excluding large plateaus.
- **Negative feedback:** Feedback that has a net effect of dampening perturbation.
- Net primary productivity: See Production, biological.
- **Non-linearity:** A relationship or process in which a small change in the value of a driver (i.e., an independent variable) produces an disproportionate change in the outcome (i.e., the dependent variable). Relationships where there is a sudden discontinuity or change in rate are sometimes referred to as abrupt and often form the basis of thresholds. In loose terms, they may lead to unexpected outcomes or "surprises."
- **Nutrient cycling:** The processes by which elements are extracted from their mineral, aquatic, or atmospheric sources or recycled from their organic forms, converting them to the ionic form in which biotic uptake occurs and ultimately returning them to the atmosphere, water, or soil.
- **Nutrients:** The approximately 20 chemical elements known to be essential for the growth of living organisms, including nitrogen, sulfur, phosphorus, and carbon.
- **Open access resource:** A good or service over which no property rights are recognized.
- **Opportunity cost:** The benefits forgone by undertaking one activity instead of another.
- **Option value:** The value of preserving the option to use services in the future either by oneself (option value) or by others or heirs (bequest value). Quasi-option value represents the value of avoiding irreversible decisions until new information reveals whether certain ecosystem services have values society is not currently aware of.
- **Organic farming:** Crop and livestock production systems that do not make use of synthetic fertilizers, pesticides, or herbicides. May also include restrictions on the use of transgenic crops (genetically modified organisms).
- **Pastoralism, pastoral system:** The use of domestic animals as a primary means for obtaining resources from habitats.
- **Perturbation:** An imposed movement of a system away from its current state.

- **Polar system:** Treeless lands at high latitudes. Includes Arctic and Antarctic areas, where the polar system merges with the northern boreal forest and the Southern Ocean respectively. See also *System*.
- **Policy failure:** A situation in which government policies create inefficiencies in the use of goods and services.
- **Policy-maker:** A person with power to influence or determine policies and practices at an international, national, regional, or local level.
- **Pollination:** A process in the sexual phase of reproduction in some plants caused by the transportation of pollen. In the context of ecosystem services, pollination generally refers to animal-assisted pollination, such as that done by bees, rather than wind pollination.
- **Population, biological:** A group of individuals of the same species, occupying a defined area, and usually isolated to some degree from other similar groups. Populations can be relatively reproductively isolated and adapted to local environments.
- **Population, human:** A collection of living people in a given area. (Compare *Community (human, local).*)
- **Positive feedback:** Feedback that has a net effect of amplifying perturbation.
- **Poverty:** The pronounced deprivation of well-being. Income poverty refers to a particular formulation expressed solely in terms of per capita or household income.
- **Precautionary principle:** The management concept stating that in cases "where there are threats of serious or irreversible damage, lack of full scientific certainty shall not be used as a reason for postponing cost-effective measures to prevent environmental degradation," as defined in the Rio Declaration.
- **Prediction** (or forecast): The result of an attempt to produce a most likely description or estimate of the actual evolution of a variable or system in the future. See also *Projection* and *Scenario*.
- Primary production: See Production, biological.
- **Private costs and benefits:** Costs and benefits directly felt by individual economic agents or groups as seen from their perspective. (Externalities imposed on others are ignored.) Costs and benefits are valued at the prices actually paid or received by the group, even if these prices are highly distorted. Sometimes termed "financial" costs and benefits. (Compare *Social costs and benefits.*)
- **Probability distribution:** A distribution that shows all the values that a random variable can take and the likelihood that each will occur.
- **Production, biological:** Rate of biomass produced by an ecosystem, generally expressed as biomass produced per unit of time per unit of surface or volume. Net primary productivity is defined as the energy fixed by plants minus their respiration.
- Production, economic: Output of a system.

Productivity, biological: See Production, biological.

- **Productivity, economic:** Capacity of a system to produce high levels of output or responsiveness of the output of a system to inputs.
- **Projection:** A potential future evolution of a quantity or set of quantities, often computed with the aid of a model. Projections are distinguished from "predictions" in order to emphasize that projections involve assumptions concerning, for example, future socioeconomic and technological developments that may or may not be realized; they are therefore subject to substantial uncertainty.
- **Property rights:** The right to specific uses, perhaps including exchange in a market, of ecosystems and their services.
- **Provisioning services:** The products obtained from ecosystems, including, for example, genetic resources, food and fiber, and fresh water.
- **Public good:** A good or service in which the benefit received by any one party does not diminish the availability of the benefits to others, and where access to the good cannot be restricted.
- **Reactive nitrogen** (or fixed nitrogen): The forms of nitrogen that are generally available to organisms, such as ammonia, nitrate, and organic nitrogen. Nitrogen gas (or dinitrogen), which is the major component of the atmosphere, is inert to most organisms.
- **Realm:** Used to describe the three major types of ecosystems on earth: terrestrial, freshwater, and marine. Differs fundamentally from *biogeographic realm*.

- **Reforestation:** Planting of forests on lands that have previously contained forest but have since been converted to some other use. (Compare *Afforestation*.)
- **Regime shift:** A rapid reorganization of an ecosystem from one relatively stable state to another.
- **Regulating services:** The benefits obtained from the regulation of ecosystem processes, including, for example, the regulation of climate, water, and some human diseases.

Relative abundance: See Abundance.

- **Reporting unit:** The spatial or temporal unit at which assessment or analysis findings are reported. In an assessment, these units are chosen to maximize policy relevance or relevance to the public and thus may differ from those upon which the analyses were conducted (e.g., analyses conducted on mapped ecosystems can be reported on administrative units). See also *System*.
- **Resilience:** The level of disturbance that an ecosystem can undergo without crossing a threshold to a situation with different structure or outputs. Resilience depends on ecological dynamics as well as the organizational and institutional capacity to understand, manage, and respond to these dynamics.
- **Resistance:** The capacity of an ecosystem to withstand the impacts of drivers without displacement from its present state.
- **Responses:** Human actions, including policies, strategies, and interventions, to address specific issues, needs, opportunities, or problems. In the context of ecosystem management, responses may be of legal, technical, institutional, economic, and behavioral nature and may operate at various spatial and time scales.
- **Riparian:** Something related to, living on, or located at the banks of a watercourse, usually a river or stream.
- **Safe minimum standard:** A decision analytical framework in which the benefits of ecosystem services are assumed to be incalculable and should be preserved unless the costs of doing so rise to an intolerable level, thus shifting the burden of proof to those who would convert them.
- Salinization: The buildup of salts in soils.
- **Scale:** The measurable dimensions of phenomena or observations. Expressed in physical units, such as meters, years, population size, or quantities moved or exchanged. In observation, scale determines the relative fineness and coarseness of different detail and the selectivity among patterns these data may form.
- Scenario: A plausible and often simplified description of how the future may develop, based on a coherent and internally consistent set of assumptions about key driving forces (e.g., rate of technology change, prices) and relationships. Scenarios are neither predictions nor projections and sometimes may be based on a "narrative storyline." Scenarios may include projections but are often based on additional information from other sources.
- **Security:** Access to resources, safety, and the ability to live in a predictable and controllable environment.
- Service: See Ecosystem services.
- **Social costs and benefits:** Costs and benefits as seen from the perspective of society as a whole. These differ from private costs and benefits in being more inclusive (all costs and benefits borne by some member of society are taken into account) and in being valued at social opportunity cost rather than market prices, where these differ. Sometimes termed "economic" costs and benefits. (Compare *Private costs and benefits.*)
- **Social incentives:** Measures that lower transaction costs by facilitating trust-building and learning as well as rewarding collaboration and conflict resolution. Social incentives are often provided by bridging organizations.
- **Socioecological system:** An ecosystem, the management of this ecosystem by actors and organizations, and the rules, social norms, and conventions underlying this management. (Compare *System*.)
- **Soft law:** Non-legally binding instruments, such as guidelines, standards, criteria, codes of practice, resolutions, and principles or declarations, that states establish to implement national laws.
- **Soil fertility:** The potential of the soil to supply nutrient elements in the quantity, form, and proportion required to support optimum plant growth. See also *Nutrients*.

Speciation: The formation of new species.

- **Species:** An interbreeding group of organisms that is reproductively isolated from all other organisms, although there are many partial exceptions to this rule in particular taxa. Operationally, the term *species* is a generally agreed fundamental taxonomic unit, based on morphological or genetic similarity, that once described and accepted is associated with a unique scientific name.
- **Species diversity:** Biodiversity at the species level, often combining aspects of species richness, their relative abundance, and their dissimilarity.
- **Species richness:** The number of species within a given sample, community, or area.
- **Statistical variation:** Variability in data due to error in measurement, error in sampling, or variation in the measured quantity itself.
- **Stock** (in fisheries): The population or biomass of a fishery resource. Such stocks are usually identified by their location. They can be, but are not always, genetically discrete from other stocks.
- **Stoichiometry, ecological:** The relatively constant proportions of the different nutrients in plant or animal biomass that set constraints on production. Nutrients only available in lower proportions are likely to limit growth.
- **Storyline:** A narrative description of a scenario, which highlights its main features and the relationships between the scenario's driving forces and its main features.
- Strategies: See Responses.

Streamflow: The quantity of water flowing in a watercourse.

- **Subsidiarity, principle of:** The notion of devolving decision-making authority to the lowest appropriate level.
- **Subsidy:** Transfer of resources to an entity, which either reduces the operating costs or increases the revenues of such entity for the purpose of achieving some objective.
- **Subsistence:** An activity in which the output is mostly for the use of the individual person doing it, or their family, and which is a significant component of their livelihood.
- **Subspecies:** A population that is distinct from, and partially reproductively isolated from, other populations of a species but that has not yet diverged sufficiently that interbreeding is impossible.
- **Supporting services:** Ecosystem services that are necessary for the production of all other ecosystem services. Some examples include biomass production, production of atmospheric oxygen, soil formation and retention, nutrient cycling, water cycling, and provisioning of habitat.
- **Sustainability:** A characteristic or state whereby the needs of the present and local population can be met without compromising the ability of future generations or populations in other locations to meet their needs.
- **Sustainable use** (of an ecosystem): Human use of an ecosystem so that it may yield a continuous benefit to present generations while maintaining its potential to meet the needs and aspirations of future generations.
- **Symbiosis:** Close and usually obligatory relationship between two organisms of different species, not necessarily to their mutual benefit.
- **Synergy:** When the combined effect of several forces operating is greater than the sum of the separate effects of the forces.
- **System:** In the Millennium Ecosystem Assessment, reporting units that are ecosystem-based but at a level of aggregation far higher than that usually applied to ecosystems. Thus the system includes many component ecosystems, some of which may not strongly interact with each other, that may be spatially separate, or that may be of a different type to the ecosystems that constitute the majority, or matrix, of the system overall. The system includes the social and economic systems that have an impact on and are affected by the ecosystems included within it. For example, the Condition and Trend Working Group refers to "forest systems," "cultivated systems," "mountain systems," and so on. Systems thus defined are not mutually exclusive, and are permitted to overlap spatially or conceptually. For instance, the "cultivated system" may include areas of "dryland system" and vice versa.
- **Taxon** (pl. taxa): The named classification unit to which individuals or sets of species are assigned. Higher taxa are those above the species

level. For example, the common mouse, *Mus musculus*, belongs to the Genus *Mus*, the Family Muridae, and the Class Mammalia.

- **Taxonomy:** A system of nested categories (*taxa*) reflecting evolutionary relationships or morphological similarity.
- **Tenure:** See *Property rights*, although also sometimes used more specifically in reference to the temporal dimensions and security of property rights.
- **Threatened species:** Species that face a high (*vulnerable species*), very high (*endangered species*), or extremely high (*critically endangered species*) risk of extinction in the wild.
- **Threshold:** A point or level at which new properties emerge in an ecological, economic, or other system, invalidating predictions based on mathematical relationships that apply at lower levels. For example, species diversity of a landscape may decline steadily with increasing habitat degradation to a certain point, then fall sharply after a critical threshold of degradation is reached. Human behavior, especially at group levels, sometimes exhibits threshold effects. Thresholds at which irreversible changes occur are especially of concern to decision-makers. (Compare *Non-linearity.*)

Time series data: A set of data that expresses a particular variable measured over time.

- **Total economic value framework:** A widely used framework to disaggregate the components of utilitarian value, including *direct use value, indirect use value, option value,* quasi-option value, and *existence value.*
- **Total factor productivity:** A measure of the aggregate increase in efficiency of use of inputs. TFP is the ratio of the quantity of output divided by an index of the amount of inputs used. A common input index uses as weights the share of the input in the total cost of production.
- **Total fertility rate:** The number of children a woman would give birth to if through her lifetime she experienced the set of agespecific fertility rates currently observed. Since age-specific rates generally change over time, TFR does not in general give the actual number of births a woman alive today can be expected to have. Rather, it is a synthetic index meant to measure age-specific birth rates in a given year.
- **Trade-off:** Management choices that intentionally or otherwise change the type, magnitude, and relative mix of services provided by eco-systems.
- **Traditional ecological knowledge:** The cumulative body of knowledge, practices, and beliefs evolved by adaptive processes and handed down through generations. TEK may or may not be indigenous or local, but it is distinguished by the way in which it is acquired and used, through the social process of learning and sharing knowledge. (Compare *Indigenous knowledge.*)

Traditional knowledge: See Traditional ecological knowledge.

- **Traditional use:** Exploitation of natural resources by indigenous users or by nonindigenous residents using traditional methods. Local use refers to exploitation by local residents.
- **Transpiration:** The process by which water is drawn through plants and returned to the air as water vapor. Evapotranspiration is combined loss of water to the atmosphere via the processes of evaporation and transpiration.
- **Travel cost methods:** Economic valuation techniques that use observed costs to travel to a destination to derive demand functions for that destination.
- **Trend:** A pattern of change over time, over and above short-term fluctuations.
- **Trophic cascade:** A chain reaction of top-down interactions across multiple tropic levels. These occur when changes in the presence or absence (or shifts in abundance) of a top predator alter the production at several lower trophic levels. Such positive indirect effects of top predators on lower tropic levels are mediated by the consumption of mid-level consumers (generally herbivores).
- **Trophic level:** The average level of an organism within a food web, with plants having a trophic level of 1, herbivores 2, first-order carnivores 3, and so on.
- **Umbrella species:** Species that have either large habitat needs or other requirements whose conservation results in many other species being conserved at the ecosystem or landscape level.

- **Uncertainty:** An expression of the degree to which a future condition (e.g., of an ecosystem) is unknown. Uncertainty can result from lack of information or from disagreement about what is known or even knowable. It may have many types of sources, from quantifiable errors in the data to ambiguously defined terminology or uncertain projections of human behavior. Uncertainty can therefore be represented by quantitative measures (e.g., a range of values calculated by various models) or by qualitative statements (e.g., reflecting the judgment of a team of experts).
- **Urbanization:** An increase in the proportion of the population living in urban areas.
- **Urban systems:** Built environments with a high human population density. Operationally defined as human settlements with a minimum population density commonly in the range of 400 to 1,000 persons per square kilometer, minimum size of typically between 1,000 and 5,000 people, and maximum agricultural employment usually in the vicinity of 50–75%. See also *System*.
- **Utility:** In economics, the measure of the degree of satisfaction or happiness of a person.
- **Valuation:** The process of expressing a value for a particular good or service in a certain context (e.g., of decision-making) usually in terms of something that can be counted, often money, but also through methods and measures from other disciplines (sociology, ecology, and so on). See also *Value*.
- Value: The contribution of an action or object to user-specified goals, objectives, or conditions. (Compare Valuation.)
- Value systems: Norms and precepts that guide human judgment and action.
- **Voluntary measures:** Measures that are adopted by firms or other actors in the absence of government mandates.

- **Vulnerability:** Exposure to contingencies and stress, and the difficulty in coping with them. Three major dimensions of vulnerability are involved: exposure to stresses, perturbations, and shocks; the sensitivity of people, places, ecosystems, and species to the stress or perturbation, including their capacity to anticipate and cope with the stress; and the resilience of the exposed people, places, ecosystems, and species in terms of their capacity to absorb shocks and perturbations while maintaining function.
- **Vulnerable species:** Species that face a high risk of extinction in the wild. See also *Threatened species*.
- **Water scarcity:** A water supply that limits food production, human health, and economic development. Severe scarcity is taken to be equivalent to 1,000 cubic meters per year per person or greater than 40% use relative to supply.
- Watershed (also catchment basin): The land area that drains into a particular watercourse or body of water. Sometimes used to describe the dividing line of high ground between two catchment basins.Water stress: See *Water scarcity*.
- Well-being: A context- and situation-dependent state, comprising basic material for a good life freedom and choice health and bo
- basic material for a good life, freedom and choice, health and bodily well-being, good social relations, security, peace of mind, and spiritual experience.
- Wetlands: Areas of marsh, fen, peatland, or water, whether natural or artificial, permanent or temporary, with water that is static or flowing, fresh, brackish or salt, including areas of marine water the depth of which at low tide does not exceed six meters. May incorporate riparian and coastal zones adjacent to the wetlands and islands or bodies of marine water deeper than six meters at low tide laying within the wetlands.
- **Wise use** (of an ecosystem): Sustainable utilization for the benefit of humankind in a way compatible with the maintenance of the natural properties of the ecosystem

Index

Italic page numbers refer to Figures, Tables, and Boxes. Bold page numbers refer to the Summary.

A

Acidification, 318-320, 396, 397, 404, 526 RAINS (Regional Acidification Information and Simulation) model, 104, 319 Adapting Mosaic scenario, 244-254 agricultural intensification, 333-335 agricultural uncertainty, 344 air pollution, 316-318, 476-477 benefits and risks of, 138, 138, 245, 286, 457 biochemical discoveries, 354 biodiversity, 13, 265, 377 climate change, 389-391 combined threats, 477 freshwater biodiversity, 392-398 habitat loss, 381-387, 476, 502 marine biodiversity, 398-401 overexploitation, 476, 502 terrestrial biodiversity, 384-392 biofuels, 344 biological pest and disease control, 360 child malnutrition, 338 climate change, 276, 320-322, 355, 389-391, 499 coastal protection, 359 community response strategies and options, 505, 509 crop area and livestock numbers growth, 365-366 cultural drivers of change, 195 cultural services, 423 diseases, emerging, 270-271 drylands, 267, 487-491 economic development, 308-309 energy use and production, 313 erosion risk, 356-358 eutrophication, 277 extreme events, 140 fertility rates, 305 fertilizer use, 328-330 fish consumption and production, 340-343 fisheries, 274-275 food demand, 333 food production, 332, 501 forest area, future of, 11, 11, 325 freshwater resources, 346-353 genetic resources, 353-354 governmental policy, 474 greenhouse gas emissions, 315, 463 Gulf of Mexico hypoxia, 279-283 human well-being, 427, 456, 457, 474 community implications, 503-504 freedom and choice, 269, 422 health, 269, 418

material needs, 267-269, 414-415 social relations and security, 269, 421 invasive species, 278 involuntary parks, creation of, 261 irrigation area growth, 336 irrigation efficiency, 367 land use or land cover change, 323-327 migration rates, 305 mining and fossil fuel extraction, 330 mortality rates, 305 NGOs and, 508, 509 outcomes for ecosystem services and human wellbeing (2050 compared with 2000), 9 policy-making for, 474 pollination, 359-360 population size, 305-307 private-sector response strategies and options, 513 proactive policies of, 227, 436, 456 provisioning and regulating services, 362-363, 423 purpose of, 4-5, 5-6, 121 significance difference in storyline for, 228 sociopolitical drivers of change, 312 South African perspective, 252-254 supporting ecosystem services, 360 surprise, 365, 424-425 synopses of, 121, 134-135, 225 technology, 310-311 trade and food prices, 337-338 trade-offs between ecosystem services, 437-438, 474 transitioning into another scenario, 141, 141-142 trends of country groups, 255 water purification, 358-359 wetlands, 265, 267, 484-487 years 2000-15, 245-247 civil society's growth, 246 economic struggles, 247 education, 246-247 managing ecosystems, 247 years 2015-30, 247-250 ecosystem services, 248-250 rise of regions, 248 years 2030-50, 250-252 civil societies, 251-252 disruptions in global commons, 251, 251 free global trade, 250-251, 251 vear 2050, 252-254 Aging of population, 306-307 Agriculture climate change and, 335-337 crop area and livestock numbers growth, 365-366

crop yield improvement, 366 diversification, role of, 5 ecological problems confronting, 23 fertilizer use. See Fertilizers, application of Gulf of Mexico, 279-283, 282-283 hybridization, 197 income from, 183 intensification of, 213, 333-335, 336, 343, 476 inverse relationship with water quality, 435 land conversion, 208-209 livestock slaughtered weight, 366 productivity increase, 367 technology and, 196-199, 197 uncertainty of estimates, 343-344 Agriculture Towards 2030 (FAO), 328 AIDS. See HIV/AIDS AIM models. See Asia-Pacific Integrated Model Air pollution emissions, 315-318, 316-318, 476-477 Amazon forest, 79 Annan, Kofi, 22 Asia-Pacific Integrated Model (AIM), 106, 154, 161-163, 164-166 Australia dryland salinization, 442, 444

B

Bamboo production and rats, 56 Bennett's law, 183 "Best case" scenario not offered, 457, 472 Bioaccumulation, 56 Biochemical discoveries, 354 Bioclimatic envelope approach, 85 Biodiversity, future of, 12-13, 13 climate change as cause of loss, 389-391, 391, 393, 462.477 community implications, 504 comparison across scenarios, 265, 266, 375-408 conversion of land, effect on, 13-14, 458 disturbance and resilience, 127 ecosystem services and, 25, 127, 378, 402-404, 405 eutrophication and. See Eutrophication forecasting changes in, 84-87 freshwater, 392-398 intervention opportunities, 402 invasive species. See Invasive species marine, 398-401 Millennium Development Goals and, 438 modeling changes in, 154-155, 454 NGOs and, 506-507 plants. See Terrestrial biodiversity population viability analyses, 85, 86-87

552 Ecosystems and Human Well-being: Scenarios

Biodiversity (continued)
private-sector implications, 511
species-area relationship and, 85, 86
substitutions, feasibility of, 28
terrestrial, 380–392
threat analyses approaches, 85, 86, 475–477, 476
tourism's effect on, 190
trade-off with land use, 435–436
Bioengineering, 458, 464
Biofuels, 344, 345, 423
Biological invasions. See Invasive species
Biological pest and disease control, 360
Biome 3 model, 84
Bonaire fisheries and tourism, 439–440, 446
Bovine spongiform encephalitis, 53

C

Cairo Program of Action, 178 Carbon dioxide. See Greenhouse gas emissions Caribbean fisheries and tourism, 439-440 no-take zones, 440-441 Caribbean Sea Sub-global Assessment, 214 Catastrophic change in ecosystems, 126 CBD. See Convention on Biological Diversity Central Africa as hot spot region, 363 comparison across scenarios, 363 Central Asia and drivers of land use change, 210 Central North Pacific model for marine biodiversity, 399, 400-401 Central Planning Bureau of the Netherlands, 37 Chernobyl, 261 Chestnut trees, 402 Child malnutrition, 10, 10, 338, 339, 368, 423, 499 China economic acceleration in, 308 energy intensity improvement rates of, 187 fertilizer use and trends in, 205 flood control in, 57, 441-442 food consumption trends in, 183 forestry policy of, 51 invasive species from, due to trade, 402 population policy of, 178 Chytridiomycosis, 211 Civil society. See also Community implications health and, 416 in Adapting Mosaic scenario, 246, 251-252 Climate change, 49, 520 agricultural yields and, 335-337 as driver of change, 175, 199-202, 301 biodiversity loss and, 389-391, 391, 393, 462, 477 comparison across scenarios, 202, 275-276, 276, 320-322, 321, 389-391, 499, 532 deforestation and, 79 ecosystem consequences of, 201-202 existing projections of, 201 greenhouse gases and aerosol precursors, 200-201 integrated assessment models and, 105-106 land cover change and, 77-81 migration and, 181

observed changes in, 199-200 path-dependency and irreversibility based on human activities, 462 regulation across scenarios, 355 soil erosion and, 357 Club of Rome, 103 Coastal ecosystems comparison across scenarios, 271, 273, 359 decision-support approach, 99-100 forecasting impacts on, 98-101 nowcast/forecast modeling, 99, 100 Cod fishing, 412 Command and control, 59, 60 Commensalism, 209-210 Community implications, 461, 472, 502-506, 503 biodiversity, 502, 504 human health and well-being, 503-505 interactions between communities, NGOs, and other response actors, 509-510 other ecosystem services, 504 priorities for near-term and long-term community responses, 504-505 provisioning and regulating ecosystem services, 502 - 503response strategies and options by scenario, 505-506 Conceptual framework of ecosystem assessment, 22-33, 26 assessment tools, 31-32 cross-scale interactions and, 29-30 drivers of change and, 29 ecosystems and their services, 25-28 human well-being as focus of, 25 poverty and, 28-29 reporting categories used in, 27 statement of problem, 23-25 strategies and interventions, 32-33 values associated with ecosystems, 30-31, 31 Conflict. See War and conflicts, effect of Consultative Group on International Agricultural Research, 197 Consumption patterns and structural transformation, 183-184, 184 Contraceptive use, 178 Control. See Socioeconomic context of ecology Convention on Biological Diversity (CBD), 22, 199, 474-481 ecosystem approach endorsed by, 25 prospects for, 377, 471, 477-480 2010 target, 387, 477-478, 479-480 response strategies beyond 2010, 478-480, 481-484 request for information from, xiii scenarios usefulness to, 460 threats to biodiversity in scenarios, 475-477, 476 climate change, 477 combined threats, 477 Convention Scorecard, 266 habitat transformation, 476 overexploitation, 476 pollution, 476-477 Convention on Migratory Species, xiii, 22 Convention to Combat Desertification, 22, 487-491

changes in dryland areas, 488 Convention Scorecard on threats to biodiversity in scenarios, 266 prospects for, 471, 489-491, 489-491 request for information from, xiii risk of desertification, 487-489 scenarios' usefulness to, 460 Creutzfeldt-Jakob disease, 53 Crops. See Agriculture Cross-cutting comparisons among scenarios, 265-283, 456 acidification, 318-320, 526 agriculture hypoxia in Gulf of Mexico and, 279-283 uncertainty and, 343-344 air pollution emissions, 315-318, 316-318 biochemical discoveries, 354 biodiversity, 265, 266, 375-408 biofuels, 344, 345 biological pest and disease control, 360 child malnutrition, 338, 339 climate change, 275-276, 276, 320-322, 321, 355, 532 coastal protection, 359 Convention Scorecard, 266 crop area and livestock numbers growth, 365-366 cultural services, 360-361, 361 drivers. 361-362 drylands, 267, 487-491 economic development, 308-309, 309 emerging diseases, 269-271 energy use and production, 312-313, 312-313, 525 erosion risk, 356-357, 356-358 eutrophication, 276-277, 526 fertilizer use, 327-330, 328-330, 529 fish consumption and production, 339-342, 341 fisheries, 271-275, 369 food production, 331-338, 501 freshwater biodiversity, 392-398 freshwater resources, 344-353, 346-349 genetic resources, 353-354 greenhouse gas emissions, 314-315, 315, 525 Gulf of Mexico agriculture and hypoxia, 279-283 human well-being, 267-269, 409-429, 426, 456, 474, 535-536 invasive species, 277-279, 401-402 irrigation efficiency, 366-367 land use or land cover change, 322-327, 324-327, 528 mining and fossil fuel extraction, 330 ornamental resources, 354 outcomes for ecosystem services and human wellbeing (2050 compared with 2000), 9 pollination, 359-360 population size, 305-306 private-sector response strategies and options, 512, 512-513, 514 provisioning services, 330-354, 362-363 regulating services, 354-360, 362-363 sea level rise, 322, 323 sociopolitical drivers of change, 312 supporting ecosystem services, 360

surprise, 364-365, 424-425 technology, 310-311, 311 terrestrial biodiversity, 384-392 trade and food prices, 337-338, 338 trade-offs between ecosystem services, 363-364, 433, 436-438, 437, 474 uncertainty, 364-365 urbanization, 279 water purification, 358-359 wetlands, 265-267 Cross-scale interactions, 29-30, 48, 50, 226, 287, 451 Cultural and religious drivers of change, 194-195, 312. See also Sociopolitical drivers of change Cultural services comparison across scenarios, 360-361, 361 defined, xiii, 25 human well-being and, 416, 423-424 poorly quantified in modeling, 433 trade-offs involving, 438 Cumulative feedbacks, 50

D

DDT, 62 Decision-making process drivers of change and, 29 public participation in, 28, 191-192 scenarios to aid in, 450, 459-461 strategies and interventions in, 32-33 trade-offs and, 433, 434-435 Deforestation, 524. See also Land cover change as driver of change, 207–208 causes of, 212-213 climate change and, 79 spread of disease and, 53 Demilitarized Zone between North and South Korea, 261 Democracy. See Public participation in decisionmaking Demographic drivers, 176-182, 304-307. See also Population growth Desertification Convention. See Convention to Combat Desertification Desertification problems, 11, 462-463. See also Drylands Development of scenarios, 2-10, 37, 39-40, 145-172. See also Modeling background, 147-148 consistent set of model inputs, 152-153 elements of, 148 flow chart of 6 global and sub-global, 150-151, 151, 450 global modeling exercise for, 152-155, 153 lessons learned from, 452-454. See also Lessons learned from scenario analysis linkages between models, 153-154, 154 linkages between spatial and temporal scales, 150-151, 151, 453 multiscale scenario development in sub-global assessments, 170-171, 171 organizational steps, 149-150 overview of procedure for, 148-151, 149 qualitative and quantitative information in, 147, 148

storylines for, 148, 150, 151-152, 453, 464-465 synthesis, review and dissemination, 150 uncertainty and, 155-156, 156, 364-365 DICE model, 106 Diet. See Food demand and production Direct drivers. See Drivers of change Disaggregation. See Regional disaggregation Diseases. See Infectious diseases Dispute resolution, 192 Disturbance in ecosystem dynamics, 127, 139-140, 139-140 island biogeography and, 55-56 Diversity of species. See Biodiversity, future of Drinking water quality, 358-359, 446, 493 Drivers of change, 29, 173-222, 297-373 climate change, 199-202, 301, 320-322 cultural and religious drivers, 194-195, 312 defined, 29, 175, 176 degree of quantification of, 304 demographic drivers, 175, 176-182, 304-307 direct drivers, 7-10, 8-9, 29, 176, 199-212, 314-330 economic drivers, 175, 182-191 indirect drivers, 7-10, 8-9, 29, 176-199, 304-314, 314 interactions among drivers and ecosystems, 29, 212-214 land conversion, 207-209 land use, 212-213, 300 plant nutrient use, 202-207 private stakeholders and, 511 scenarios and, 125-126, 361-362 science and technology drivers, 195-199 sociopolitical drivers, 191-194, 312 Drylands. See also Convention to Combat Desertification defined, 208 degradation of, 11-12, 208 salinization in Australia, 442, 444

Ε

Ecological engineering, 446-447 TechnoGarden scenario and, 136-137 Ecology defined, 52 theories important for scenarios from, 52-59 Economic drivers of change, 4, 175, 182-191 changes in economic sectors by selected countries, 184 consumption patterns and structural transformation, 183-184, 184 determinants of economic growth and development, 186 distribution and globalization, 184-185 economic distortions, 185-186 ecosystem consequences of, 187-189 energy and materials intensity for productivity, 186-187, 188 in scenarios, 191, 307-309, 309 per capita GDP growth, 184, 185, 186, 307 tourism and the environment, 189-191, 190 Economics and ecology, 62

Economy in scenarios, 230, 284, 456-457 income. See Income growth integrated assessment models and, 105-106 liberalization, effect of, 4, 175 national security and, 500 Ecopath with Ecosim. See EwE (Ecopath with Ecosim) software Ecosystem approach, 25 Ecosystem feedbacks, 47, 49-50, 50 Ecosystem function and species abundance, 403, 404 Ecosystem management, 59-62 changes in human behavior and, 458 concentrating on single level of control, disadvantages of, 226 differences in scenarios due to, 6, 121-122 economics and, 62-64 human well-being and, 286 neglect of slow changes leading to increased susceptibility to large, rapid changes, 6, 443-444 political ecology and, 63-64 proactive or anticipatory, 7, 7, 227, 436, 456 reactive, 227, 436, 456 uncertainty and, 60 Ecosystem services. See also Cultural services; Provisioning services; Regulating services biodiversity and, 25, 127, 378, 402-404, 405 breakdowns in scenarios, 139-140, 139-140 cautions about quantitative models, 445 characteristics of trade-offs, 442, 442-445 choice of ecosystem trade-offs, 443 slowly changing factors, 6, 443-444 spatial trade-offs, 444-445 temporal trade-offs, 444 unknown and unanticipated trade-offs, 443 complex and cascading effects of trade-offs, 447 defined, xiii, 23 dilemmas in decisions, 445-447 future assessments of, 15-16, 450-451 future of, 10-12, 48, 122 human services balanced with, 446 in conceptual framework, 25-28 interactions among, 431-448 linkage with human well-being, 24, 456 scenarios focusing on, 3, 119-143 supporting urban areas, 279 trade-offs of. See Trade-offs transitions among scenarios, 140-142, 141 types by geographic area, xiv values associated with, 30-31, 31, 63 Ecosystems boundaries for, 25 catastrophic change in, 126 contrasts among, 3 defined, xiii, 23, 52 envisioning future for, 2 importance of, 47 simplification of, 446 types by geographic area, xiv Ecotourism, 24 Ecuador and aquaculture, 47

Education

Adapting Mosaic scenario, 246-247 as sociopolitical driver, 192 El Niño-Southern Oscillation (ENSO), 58, 96 Endangered Species Act (U.S.), 63 Endangered species in Demilitarized Zone between North and South Korea, 261 Energy biofuels, 344 integrated assessment models and, 105–106 intensity changes, 519 Millennium Development Goals and, 493 productivity and, 186-187, 188 use and production, 312-313, 312-313, 525 Engel's law, 183 ENSO (El Niño-Southern Oscillation), 58, 96 Environmental Kuznets Curve, 51, 126, 187-188 Environmental Outlook (OECD), 41 Environmental refugees, 181 Erosion. See Soil degradation Euphrates-Tigris Integrated Watershed Management Project in Adapting Mosaic scenario, 249 European colonization and spread of disease, 53 European Union (EU) food production and demand projections, 82 Eutrophication, 318-320, 533 biodiversity loss and, 391-392, 395-397, 463 comparison across scenarios, 276-277, 526 models to predict ecosystem and policy-relevant impacts, 88-89, 90 Evolutionary theory, 52, 58 EwE (Ecopath with Ecosim) software, 368 description of, 163-166, 167-169 Extinction of local species. See Biodiversity, future of Extreme events. See also Disturbance; Surprise differences in scenarios due to, 6, 6-7, 139-140,

139-140, 286-287, 287

F

Failed states, 260 FAO. See Food and Agriculture Organization FAPRI (Food and Agriculture Policy Research Institute), 81-83. See also IMPACT (International Model for Policy Analysis of Agricultural Commodities and Trade) model Feedbacks. See specific type Fertility changes, 178-179, 182, 305 Fertilizers, application of as driver of change, 175, 202-207 ecosystem consequences of, 28, 205-206 in scenarios, 207, 327-330 nitrogen use and trends, 202-203, 202-204, 205-206, 327-330, 328-330, 523, 529 phosphorus use and trends, 204, 204-205, 206, 523 potassium use and trends, 205, 205, 206 effect on waters, 13, 14, 440 technology and, 197, 198, 199 U.S. farmland and effect on water resources, 440, 443 Fish and fisheries biodiversity losses in, 377, 394, 394-398

comparison across scenarios, 271-275, 272-273, 338-343, 341-342, 369 forecasting changes in populations and harvest, 94-98, 368 multispecies approaches, 95-96 single-species approaches, 94-95 uncertainty analysis and, 96-97 future demand for, 10-11, 23, 301, 338-343 lobster fishing in Maine, 441 mangrove destruction and loss of coastal fisheries, 47 MSY applications to fisheries, 60 no-take zones in St. Lucia, 440-441 Order from Strength scenario, 244 overfishing, effect of, 463 reorganization due to introduction of shrimp, 54 technology and, 199 Flood control in China, 57, 441-442 Florida Keys and white pox disease, 211 Food and Agriculture Organization (FAO), 81-83, 193, 208, 209, 324 Agriculture Towards 2030 (AT 2030), 328 Food and Agriculture Policy Research Institute (FAPRI), 81-83. See also IMPACT (International Model for Policy Analysis of Agricultural Commodities and Trade) model Food demand and production. See also Food security changes projected in scenarios, 331-338, 332-333, 423.501 dietary preferences and, 53, 300, 334-335 income-related, 183-184, 500 modeling for, 367-368 trade-offs and, 436 forecasting changes in, 81-84 Food security affordability of food and, 343 future demand for, 10, 301, 494 government concern for, 500-501 soil erosion and, 357-358 Food webs, 56, 89 Forecasting, 57-58. See also Modeling; Scenarios biodiversity and extinction, 84-87 coastal ecosystems, 98-101 fish populations and harvest, 94-98 food demand and supply, 81-84 human health, 101-102 land cover and use, 74-76 impact on local and regional climates, 77-81 nitrogen cycle, 90-94 water quality and phosphorus cycling, 87-90 Forest area. See also Deforestation China's policy on, 51 future of, 11, 11, 325 property rights, effect of, 63 Tanzania common forest resources, 415 Fossil fuel use, 330 Fragmentation, 57, 474. See also Order from Strength scenario Freedom of choice and human well-being, 28, 269, 421-422 Freshwater biodiversity, 392-398 acidification and, 395-397

description of Freshwater Biodiversity Model, 169-170. 170 development of, 155 effects of drivers and human well-being, 398 eutrophication and, 395-397 forecasting loss, 394-395 hot spots and Ramsar sites, 397-398 multiple drivers and interactions, 398 qualitative approaches to forecasting change, 395 qualitative results for fish biodiversity, 396-398 quantitative results for fish biodiversity, 396, 397 temperature and, 396 Fuel. See Biofuels; Energy FUND model, 106 Future assessments of ecosystem services, 15-16, 450 - 451Future of ecosystem services. See Sustainability and the future

G

Gender equality and Millennium Development Goals, 493 Genetic resources, 353-354 Genetically modified organisms, 197-198, 257, 458 Global Assessment of Soil Degradation (GLASOD), 208 Global Environment Outlook (UNEP), 40, 106, 148, 328 Global Ocean Observatory Laboratory, 99 Global Ocean Observing System, 99 Global Orchestration scenario, 230-237 agricultural intensification, 333-335 agricultural uncertainty, 344 air pollution, 316-318, 476-477 benefits and risks of, 137-138, 138, 230, 286, 456 biochemical discoveries, 354 biodiversity, 265 climate change, 389-391, 477 combined threats, 477 freshwater biodiversity, 392-398 habitat loss, 381-387, 476, 502 marine biodiversity, 398-401 overexploitation, 476, 502 terrestrial biodiversity, 384-392 biofuels, 344 biological pest and disease control, 360 branch points for, 232 child malnutrition, 338 climate change, 275-276, 355, 389-391, 462, 499 coastal protection, 271, 359 community response strategies and options, 505, 509 crop area and livestock numbers growth, 365-366 cultural services, 423 diseases, emerging, 269-270 drylands, 267, 487-491 economic development, 308-309, 456 energy use and production, 313 erosion risk, 356-358 eutrophication, 277 extreme events, 140 fertility rates, 305 fertilizer use, 328-330 fish consumption and production, 339-343

fisheries, 271-273 food demand, 332-333 food production, 331-332, 501 freshwater resources, 346-353, 534 genetic resources, 353-354 government commitment to solving problems, 473 greenhouse gas emissions, 315, 463 Gulf of Mexico hypoxia, 279-283 human well-being, 425, 456, 474 community implications, 503-504 freedom and choice, 269, 421-422 health, 132, 269, 417 material needs, 267-269, 413-414 social relations and security, 269, 420 invasive species, 277 involuntary parks, creation of, 261 irrigation area growth, 336 irrigation efficiency, 367 land use or land cover change, 323-327 migration rates, 305 mining and fossil fuel extraction, 330 mortality rates, 305 NGOs and, 508, 510 outcomes for ecosystem services and human wellbeing (2050 compared with 2000), 9 policy-making for, 473 pollination, 359-360 population size, 305-307 private-sector response strategies and options, 512 provisioning and regulating services, 362-363, 423 purpose of, 4, 4-5, 121 reactive policies of, 227, 436, 456 sea level rise, 322 sociopolitical drivers of change, 312 South African perspective and, 237 supporting ecosystem services, 360 surprise, 365, 424-425 synopses of, 121, 126, 128, 129-133, 225 technology, 310-311 trade and food prices, 337-338 trade-offs between ecosystem services, 363, 444, 474 transitioning into another scenario, 140-141, 141, 427 uncertainty of, 456 water purification, 358-359 wetlands, 267, 484-487 years 2000-15, 230-233 environmental issues, 233 global connectedness, 231 legacy of twentieth century, 230-231 promising developments, 232 social and economic policy, 231-232 years 2015-30, 233-235 agriculture, 234-235 global equity, 234 global health concerns, 233-234 greening of attitudes, 234 increased globalization through diversity, 233 new trade order, 234 years 2030-50, 235-236 benefits and risks, 235-236 intellectual property, 235 years 2050-2100, 236-237

Global Scenario Group (GSG), 40, 41, 42, 43, 148 Global Strategy for Plant Conservation, 475 Globalization economic drivers of change and, 184-185 human well-being and global cooperation, 225 international policies and agreements for integrated ecosystem management, 459, 499 Millennium Development Goals and global partnerships, 493 regional disaggregation and, 39 scenarios focusing on, 121, 126, 128. See also Global Orchestration scenario Governmental implications. See National government implications Great Lakes water quality and biological invaders, 441 Green Revolution for food crops, 197, 198 Green technology, investment in, 5, 136-137 Greenhouse gas emissions. See also Climate change forecasting changes in, 90-94, 200-201, 201, 463, 521 in scenarios, 10, 314-315, 462, 525 land cover change and, 79 observed changes in, 200, 521-522 GSG. See Global Scenario Group Guerilla warfare, 425 Gulf of Mexico agriculture and hypoxia, 279-283, 282-283, 440, 444 Gulf of Thailand fish landings, 340, 341 marine biodiversity model, 399, 399-400 species turnover in, 199 Gulf War (1991), 193 GUMBO model, 104, 105

H

Habitat loss community overexploitation and, 502 local species loss due to, 12-13, 13, 377, 384-385, 385-386, 393, 476, 502 vascular plant loss due to, 385-387, 387-389 Health, human. See Human well-being Hierarchy theory, 52-54, 58 Historical perspective for scenarios, 35-44 after 1995, 40-42, 41-42 ecology overlooked in, 25 major studies, 40-42 modeling-based scenarios (prior to 1995), 38 narrative-based scenarios, 38, 43 past as prelude, 42-43, 450 present-day scenarios, 37, 39-40 prior to 1995, 37, 38 HIV/AIDS, 180, 211, 228, 493 Horizontal integration, 103 Hotspot regions comparison across scenarios, 363 freshwater biodiversity, 397-398 Human behavior changes for better ecosystem management, 458 cultural and religious drivers of, 194-195 in scenarios, 152 Human well-being as focus of ecosystem assessment, 25

community implications, 503-505 comparison across scenarios, 267-269, 268, 286, 409-429, 426, 456, 474, 535-536 defined. 23 ecological surprises and, 424 forecasting impacts on, 101-102 freedom and choice, 28, 269, 421-422 future of, 14-15, 16, 47 global cooperation and, 225 health, 28, 269, 416-419 linkage with ecosystem services, 24, 456 material needs, 28, 267-269, 413-416 NGOs and, 506, 507 poverty reduction and, 28-29 risk, vulnerability, and social coping ability, 412-413 social relations and security, 269, 419-421 social surprises and, 411, 412, 424-425 vulnerability and, 424-425 war's effect on, 193 Hunger. See Food security; Malnutrition rates Millennium Development Goals to eradicate. See Millennium Development Goals Hybridization, 197 Hypoxia. See Gulf of Mexico agriculture and hypoxia Hysteresis or path-dependency, 462

I

IAMs. See Integrated assessment models ICAM model, 106 IFPRI (International Food Policy Research Institute), 81 - 83Ignorance, 39 IIASA (International Institute for Applied Systems Analysis), 304 IMAGE (Integrated Model to Assess the Global Environment) model, 41, 42, 84, 106, 153-154 description of, 157-158, 158-159 terrestrial biodiversity and, 380 Immigration, 180-181, 182 agricultural employment and, 198 assumptions in scenarios, 305 IMPACT (International Model for Policy Analysis of Agricultural Commodities and Trade) model, 82-83, 153-154 description of, 158-160, 160-161 malnutrition rates, 368 productivity growth, 367 Income growth, 175, 517-519 effect of, 183 in scenarios, 229 pollution abatement and, 187 Incremental learning, 61 India bamboo production and rats in, 56 food consumption trends in, 183-184 in Adapting Mosaic scenario, 248 in Global Orchestration scenario, 236 in Order from Strength scenario, 242 in TechnoGarden scenario, 258 phosphorus use and trends in, 205 spirit sanctuaries in, 23 vulture declines in, 439

556 Ecosystems and Human Well-being: Scenarios

Indirect drivers. See Drivers of change Infectious diseases. See also specific disease ecology of emerging diseases, 53, 102, 464 comparison across scenarios, 269-270, 270 human-driven movement of, effect of, 175, 211-212 in failed states. 260 pandemic, 464 Information sharing in Adapting Mosaic scenario, 135 Institutional factors in scenarios, 152 Integrated assessment models (IAMs), 39, 102-107, 105.463 Interactions among drivers and ecosystems, 29, 212-214, 431-448 case studies, 438-442 Interactive feedbacks, 50 Intergovernmental Panel on Climate Change (IPCC), 37, 80, 199, 320, 527. See also Special Report on Emissions Scenarios (SRES) International Food Policy Research Institute (IFPRI), 81-83 International Institute for Applied Systems Analysis (IIASA), 304 International migration. See Immigration Interventions biodiversity losses, opportunities for, 402 MA assessment of, 32-33 Interviews with stakeholders, 3, 4, 121, 122–124, 124 - 125Invasive species, 209-211, 401-402 comparison across scenarios, 277-279, 278 ecosystem consequences of, 209-211 Global Orchestration scenario, 132-133 Great Lakes water quality and, 441 human-driven movement of, effect of, 175, 209-211 Involuntary parks, creation of, 261 IPCC. See Intergovernmental Panel on Climate Change Irreversibility, 434, 458, 461-464 Irrigation area growth among scenarios, 336 basin-level efficiency, 366-367 use of water for, 14, 349-350 Island biogeography, 54-55

J

Jamaica fisheries and tourism, 439–440 Japan economic acceleration in, 308 labor productivity in, 187 rice crop increases in, 203–204 Johannesburg Declaration, 460, 461, 494–500

K

Knowledge gaps about robustness and resilience of ecosystems, 286 in ecological understanding, 59 in modeling abilities, 107–108, 450, 451, 465–466 in predicting cross-scale interactions, 287
Knowledge specialization, 192
Korea's Demilitarized Zone, 261
Kuznets Curve. See Environmental Kuznets Curve
Kyoto Protocol, 474

L

Lakes See Water resources Lakeshore development in northern U.S., 439 Land cover change. See also Deforestation as driver of change, 49, 175 comparison across scenarios, 322-327, 324-327 forecasting, 74-76 impact of changes on local and regional climates, 77 - 81Land use change. See also Agriculture; Deforestation; Urban growth and urbanization as driver of change, 207-209, 458 agricultural conversion, 208-209 biological invasions and ecosystem consequences, 209-211 deforestation, 207-208 diseases and ecosystem consequences, 211-212 dryland degradation, 208 urbanization, 209 biodiversity, effect on, 377, 458 comparison across scenarios, 322-327, 324-327, 528 difficulty in modeling of, 80 drivers of, 212-213, 300 forecasting, 74-76 future demand for, 11, 11 importance of, 450, 451, 458 trade-off with biodiversity, 435-436 Landmines, 193 Landscape ecology, 56-57, 58 Latin America's transportation innovation in TechnoGarden scenario, 256-258, 259 Lessons learned from scenario analysis, 449-467 analytical typology of, 452, 452 "best case" scenario not offered, 457, 472 biodiversity modeling, 454 future assessments benefiting from, 450-451 information gaps and research needs, 464-466 integrated assessment approach, 454-455, 454-455 interactions and trade-offs, assessment of, 454 path-dependency and irreversibility, 462 policy, planning, and development frameworks, 459-464 replacement of some ecosystem services, 454, 458 robust findings, 457-458 scenario development process, 452-454 sustainability requiring mixed scenarios, 456 The Limits to Growth (Meadows et al.), 62 Lobster fishing in Maine, 441, 446 Local solutions and effect on global problems, 49, 50, 226, 284. See also Community implications Lurching learning, 61

М

MA. See Millennium Ecosystem Assessment
Macroevolutionary theory, 52
Maine lobster fishing, 441
Malaria, 53, 101, 250, 464
Malnutrition rates, 10, 10, 338, 339, 368, 423, 499
Marine biodiversity, 379, 398–401. See also Freshwater biodiversity
Benguela current model, 400
Central North Pacific model, 400–401

change across scenarios, 399-401 Gulf of Thailand model, 399-400 modeling changes in, 155 Markets for ecological management, 62 Material needs and human well-being, 28, 267-269, 413-416 Materials requirements for productivity, 186-187, 188 Maximum sustained yield (MSY), 60 MDGs. See Millennium Development Goals Meat, increased demand for. See Food demand and production Microevolutionary theory, 52, 58 Middle East as hot spot region, 363 comparison across scenarios, 363 food import dependence in, 300 Midwest Organic Agriculture Project in Adapting Mosaic scenario, 250 Migration. See Immigration Millennium Development Goals (MDGs) implication for national governments and, 492-494 policy reform and, 42 prospects for reaching, 471 scenarios in relation to, 14, 460-461 specific goals of, 492-493 trade-offs to achieve, 438 Millennium Ecosystem Assessment (MA) assessment tools for, 31-32 assessments as part of, xiv, xv goals of, 47 reporting categories of, 26, 27 Mining fossil fuel extraction and, 330 Zambia mine effluent remediation by natural wetlands, 440, 442, 443, 446 Mississippi River drainage. See Gulf of Mexico agriculture and hypoxia MIT's Integrated Assessment Model, 106 Modeling, 31, 71-115, 367-368. See also Forecasting; Scenarios; specific models biodiversity and, 154-155, 454 criticism of early global environmental modeling, 62 EwE (Ecopath with Ecosim) software, 163-166 food demand and supply, 81-84 gaps in modeling abilities, 107-108, 450, 451, 465-466 integrated assessment models, 39, 102-107, 105 land cover or use change, 74-81 linkages with scenarios, 228-230 predictive modeling, shortcomings of, 40 reporting regions for global modeling, 517 types of, 73 Modeling-based scenarios (prior to 1995), 38 Monitoring, advantages of, 14 Montreal Protocol, adoption of, 51 Mortality, 179-180, 182, 228, 305 MSY (Maximum sustained yield), 60

Ν

Narrative-based scenarios, 42–43, 43. See also Development of scenarios prior to 1995, 38

National Center for Ecological Analysis and Synthesis, University of California, Santa Barbara, 84 National government implications, 472, 491-501 economic growth and, 500-501 food production and, 500-501 food security and, 500-501 long-term implications for Johannesburg Declaration, 494-500, 495-498 medium-term implications for MDGs, 492-494 security concerns and, 500 stable government structures and, 500-501 National Research Council of the U.S. National Academy of Sciences, 84 National security economic growth and, 500 Order from Strength scenario and, 133, 134, 228 scenarios that focus intensively on, 226, 284 Natural capitalism and TechnoGarden scenario, 136, 474 Natural disasters. See also Surprise Adapting Mosaic scenario and, 135 New York City and drinking water quality, 446 New Zealand Resource Management Act and Treaty of Waitangi, 504 NGOs. See Nongovermental organizations Nitrogen cycle. See also Eutrophication biodiversity, effect on, 391-392, 392-393, 396-397 export in rivers, modeling of, 91-92 feedback between nitrogen and key ecosystem processes, 92-93 forecasting changes in, 90-94 ocean and coastal biogeochemistry models, 92 terrestrial process-based models, 91 transport models, 91-92 Nitrogen oxides emissions, 317, 319 Nitrogen use. See Fertilizers, application of Non-utilitarian value paradigm, 31 Nongovermental organizations (NGOs), 192, 461, 472, 506-508 biodiversity loss and overexploitation, 506-507 human health and well-being, 506, 507 interactions with communities and other response actors, 509-510 priorities for near-term and long-term responses, 506-508 provisioning and regulating ecosystem services, 506, 507 Nonlinear feedbacks, 50 Nonrenewable resources and trade-offs, 433 Norms, cultural, 195 North Benguela fish landings, 341, 342 marine biodiversity model, 399, 400 North Pacific Ocean regime shift in marine ecosystem, 463 Northern Africa climate change in, 462 food import dependence in, 300

0

Opportunities for intervention, 402 Order from Strength scenario, 237–244 acidification, 319–320 agricultural intensification, 333-335, 529 agricultural uncertainty, 344 air pollution, 316-318, 476-477 benefits and risks of, 138, 138, 239, 286, 456-457 beyond 2050, 244 biochemical discoveries, 354 biodiversity, 13, 265, 377 climate change, 389-391 combined threats, 477 freshwater biodiversity, 392-398 habitat loss, 381-387, 476, 502 marine biodiversity, 398-401 overexploitation, 476, 502 terrestrial biodiversity, 384-392 biofuels, 344 biological pest and disease control, 360 child malnutrition, 338 climate change, 276, 320-322, 355, 389-391, 499 coastal protection, 359 community response strategies and options, 505, 509 crop area and livestock numbers growth, 365-366 cultural services, 424 diseases, emerging, 270 drylands, 267, 487-491 economic development, 308-309, 456 energy use and production, 313 erosion risk, 356-358 eutrophication, 277 extreme events, 139 failed states and pirate zones, 260 fertility rates, 305 fertilizer use, 328-330 fish consumption and production, 339-343 fisheries, 244, 273-274 food demand, 332-333 food production, 331-332, 501 forest area, future of, 11, 11, 325 freshwater resources, 346-353 genetic resources, 353-354 Global Orchestration becoming, 427 greenhouse gas emissions, 315, 463 Gulf of Mexico hypoxia, 279-283 human well-being, 425, 427, 456, 474 community implications, 503-504 freedom and choice, 269, 422 future of. 15 health, 269, 417-418 material needs, 267-269, 414 social relations and security, 269, 420-421 invasive species, 277 involuntary parks, creation of, 261 irrigation area growth, 336 irrigation efficiency, 366-367 land use or land cover change, 323-327, 528 largest quality decrease in ecosystems in, 267, 300, 456-457 migration rates, 305 mining and fossil fuel extraction, 330 mistrust of global institutions, 473-474 mortality rates, 305

NGOs and, 508, 509

outcomes for ecosystem services and human wellbeing (2050 compared with 2000), 9 policy-making for, 473-474 pollination, 359-360 population size, 305-307 private-sector implications, 512-513 private-sector response strategies and options, 512 - 513provisioning and regulating services, 362-363, 423 purpose of, 4, 5, 121 reactive policies of, 227, 436, 456 sociopolitical drivers of change, 312 supporting ecosystem services, 360 surprise, 365, 424-425 synopses of, 121, 128, 133-134, 225 technology, 310-311 trade and food prices, 337-338 trade-offs between ecosystem services, 363, 436-437, 444, 474 transitioning into another scenario, 141, 141-142 unsustainability of, 226, 287, 457 water purification, 358-359 wetlands, 265, 267, 484-487 years 2000-15 and fragmentation, 238-240 years 2015-30, 240-243 economic fragmentation, 240-241 environmental decline, 242-243 health and safety, 241 new trading blocs, 241-242 sanctions on poor countries, 241 tourism and security, 241 years 2030-50, 243-244 declining ecosystem services, 243 downward cycles, 243-244 economic performances, 243 Organisation for Economic Co-operation and Development energy and productivity, 186, 187 Environmental Outlook, 41 food demand and supply projections, 81-83 on productivity increases, 187 per capita GDP growth, 186 technology and productivity, 196 Organisms bioengineered. See Genetically modified organisms movement of. See Invasive species Ornamental resources, 354 Ozone layer, 51, 62

Ρ

Patch dynamics, 55–56
Path-dependency, 462
Percolation theory, 56
Pest control. See Biological pest and disease control
Phosphorus. See also Fertilizers, application of cycling and water quality, 87–90
transport models, 87–88, 89–90
use and trends, 204, 204–205, 523
Pirate zones, 260
Plant diversity. See Biodiversity, future of
Plant nutrients. See Fertilizers, application of
Polestar model, 104, 105

Policy synthesis for stakeholders, 459, 469-515 Political drivers of change, 312. See also Sociopolitical drivers of change Pollination, 359-360 Population growth, 175, 176-182, 177, 182, 304-307 aging of population, 306-307 assumptions, 305-306 current conditions, 176-178, 177 ecosystem consequences of, 181-182 fertility changes, 178-179 in scenarios, 152, 182, 182, 229 international migration, 180-181 mortality decline, 179-180 Potassium use. See Fertilizers, application of Poverty-wealth gap agricultural advancements and, 198 ecosystem degradation and, 23 environmental improvements linked to poverty reduction, 126 food consumption and, 500 human well-being and poverty reduction, 28-29 Millennium Development Goals to reduce. See Millennium Development Goals Order from Strength scenario and, 133-134, 227, 274.500 reliance of the poor on ecosystems, 47, 284 unequal access to ecosystem services, 28 Prediction, 57-58. See also Scenarios Private-sector implications, 192, 461, 472, 510-513 biodiversity change and, 511 drivers of change in ecosystem services, 511 ecosystem function change and, 511 linkages and stakes, 510-511 response strategies and options in scenarios, 512, 512-513, 514 Productivity agriculture, 367 innovation and technological change, 196 Progressive governance, 192 Property rights, effect of, 63 TechnoGarden scenario and, 136 Provisioning services. See also specific type (e.g., food production) community implications, 502-503 comparison across scenarios, 330-354, 362-363, 458 defined, xiii, 25 focus on, effect of, 14, 15 future demand for, 10, 300, 302-303 human well-being and, 416, 422-423 NGOs and, 506, 507 trade-offs, 436 Public participation in decision-making, 28, 191-192

Q

Qualitative and quantitative analysis in assessment, **4**, 40, *40* in scenario development, 147, 148, 454 trade-offs, cautions of using, 445

R

Rainfall, 200, 321–322, 526. See also Climate change difficulty in modeling of, 80

RAINS (Regional Acidification Information and Simulation) model, 104 Ramsar Convention on Wetlands, 22, 482-487 Convention Scorecard on threats to biodiversity in scenarios, 266 prospects for, 471, 486-487, 486-487 request for information from, xiii scenarios usefulness to, 460 threats to wetlands in scenarios, 484-486, 485 Recycling and biotic effects models, 88-89 Reductionist approaches to science, 102 Reefs, change from coral to algal, 199 Regional disaggregation, 39 scenario focusing on, 128, 134, 228. See also Adapting Mosaic scenario Regionalization, effect of, 4, 226 scenarios focusing on, 121, 128. See also Order from Strength scenario Regulating services, 302-303. See also specific type (e.g., air quality) community implications, 502-503 comparison across scenarios, 354-360, 362-363 defined, xiii, 25 human well-being and, 416, 423 NGOs and, 506, 507 trade-offs, 363-364, 436 Religious drivers of change. See Cultural and religious drivers of change Resilience as ecology management approach, 60-61 defined and explained, 231 ecosystem services and, 127 Resources Working Group, xvi Rinderpest virus, 211 Risk and human well-being, 412-413 Risk assessment, 32-33 River blindness, 47 Rivers, 377. See also Water resources Roads, effect of, 57 ROMS (Regional Ocean Modeling System), 99 Royal Dutch/Shell use of scenario analysis, 37

S

St. Lucia no-take zones, 440-441 Salinization of drylands in Australia, 442, 444 Salmon, farmed, 56 SARS, 269, 464 Scenarios, 45-70. See also Adapting Mosaic scenario; Global Orchestration scenario; Order from Strength scenario; TechnoGarden scenario analytical typology of, 452, 452 application of theory to, 64, 65 benefits and risks across, 137-139, 138, 285, 286, 450 breakdowns of ecosystem services in, 139, 139-140 characteristics of, 227 combining for advantageous approaches, 14, 16-17 consequences of possible changes in development paths, 284-285 contrasts among, 3, 3, 122, 129-131, 265-283, 456. See also Cross-cutting comparisons among scenarios defined, xxi, 2, 147

development of. See Development of scenarios drivers of change and, 125-126, 361-362 ecological management dilemmas and, 124-125 gaps in knowledge and, 286 historical perspective. See Historical perspective for scenarios integrated approach to, 39, 39 issues to be addressed by, 122-126 lessons learned from, 452-454. See also Lessons learned from scenario analysis linkage with quantitative modeling, 228-230 modeling and. See Modeling monitoring, advantages of, 14 multiple futures for, 39 multiple pathways to outcomes, 300 outcomes for ecosystem services and human wellbeing (2050 compared with 2000), 9 overview of, 126-129 purpose of using, 32, 48-52, 121, 148, 450, 451, 454 quantification and narrative requirements for, 40 rationale and overview, 119-143 robust findings across, 285 storylines. See Development of scenarios theories and ideas relevant for, 52-59 transitions among, 122, 140-142, 141, 427, 450 uncertainty and, 285-286 user needs and core questions for, 122-123, 152, 283-287 value of, 51-52 Scenarios Working Group, xvi, 129 Schistosomiasis, 48 Science and technology drivers, 195-199 agricultural science and, 196-199, 197 ecosystem consequences of, 199, 458, 464 in scenarios, 199 innovation and technological change, 196, 458 Scientific Committee on Ocean Research workshop, 199 Sea level rise, 200, 322, 323, 462. See also Climate change Security and human well-being, 28, 419-421 Sensitivity analysis, 156 Shrimp in lakes of Columbia River Basin, 54 SimCoast, 100 Smuggling and failed states, 260 Snails and schistosomiasis, 48 Social learning, 61-62 Social relations and human well-being, 28, 419-421 Social surprise. See Surprise Socioeconomic context of ecology, 59-62 adaptive management and, 61 command and control, 59, 60 managing for resilience, 60-61 scenarios and, 461 social learning and, 61-62 uncertainty and control, 59-60, 60 Sociopolitical drivers of change, 191-194, 312, 312 dispute resolution, 192 ecosystem consequences of, 192-194 education and knowledge and, 192 in scenarios, 194

public participation in decision-making, 28, 191 - 192role of state relative to private sector, 192 war and ecosystem services and human well-being, 193 Soil degradation, 355-358, 356-357 South Africa blackfly Simulim chutteri, 47 Working for Water program, 504 South Asia as hot spot region, 363 comparison across scenarios, 363 South Korea economic acceleration in, 308 endangered species in Demilitarized Zone, 261 Southern Africa in Adapting Mosaic scenario, 254, 256 in Global Orchestration scenario, 237, 238 Southern African Millennium Ecosystem Assessment, 228 Southern African Sub-global Assessment, 213 Spatial scales ecosystem service interactions and, 434 linkages with temporal scales, 150-151, 151, 453 Spatial trade-offs, 444-445 Special Report on Emissions Scenarios (SRES), 40, 41, 42, 43, 49, 58 energy use assumptions from, 312 focus of, 466 MER-based income projections used in, 307 models used in, 106, 107 projected climate changes, 201 qualitative and quantitative scenarios combined in, 148 Species abundance and ecosystem function, 403, 404 Spruce budworm, 53 SRES. See Special Report on Emissions Scenarios Stakeholders. See also Decision-making process importance of, 24 interactions between communities, NGOs, and other response actors, 509-510 interviews with, 3, 4, 121, 122-124, 124-125 policy synthesis for, 459, 469-515 scenarios' usefulness for, 459-461 Storylines. See Development of scenarios Sub-global assessments and multiscale scenario development, 170-171, 171 Sub-Saharan Africa environmental refugees in, 181 in Adapting Mosaic scenario, 253 in Global Orchestration scenario, 237 in Order from Strength scenario, 242, 245 in TechnoGarden scenario, 259 rapid changes in scenarios, 300 rinderpest virus in, 211 scenarios focused on conditions in, 228 water use increases, 300 Substitutions, feasibility of, 28 Successional processes, 55-56 Sulfur dioxide emissions, 316, 318, 476-477 Supporting ecosystem services, 360, 416 comparison across scenarios, 458

policy-makers ignoring, 433, 443-444 trade-offs and, 436 Surprise ability to cope with, 226 climate, ecology, and carbon, 49 defined, 39 differences of magnitude in scenarios, 122, 286-287, 287, 364-365, 424-425 global environmental surprise as result of local focus, 226 Global Orchestration scenario and, 132-133 social surprise distinguished from ecological surprise, 412 human well-being and, 411, 412, 424-425 Sustainability and the future, 10-12, 23, 28, 36-37, 47, 48.122 Johannesburg Declaration and, 494-500, 495-498 Millennium Development Goals and, 471-472, 493 technology and engineered ecosystems, 225-226, 456-457 Synergism, 433-434, 445 Synthesis of scenarios for best outcomes, 14, 16-17, 64-66, 361-365, 472, 514-515

T

Tanzania and forest resources management, 415 TARGETS model, 104-105 Taxes and subsidies, effect of, 175 TechnoGarden scenario, 254-264 acidification, 319-320 agricultural intensification, 333-335 agricultural uncertainty, 344 air pollution, 316-318, 477 benefits and risks of, 138, 138-139, 257, 286, 457 biochemical discoveries, 354 biodiversity, 265, 377 climate change, 389-391 combined threats, 477 freshwater biodiversity, 392-398 habitat loss, 381-387, 476 marine biodiversity, 398-401 overexploitation, 476, 502 terrestrial biodiversity, 384-392 biofuels, 344 biological pest and disease control, 360 challenges 2050-2100, 264 child malnutrition, 338 climate change, 276, 320-322, 355, 389-391, 462, 499 coastal protection, 359 community response strategies and options, 505-506, 509 crop area and livestock numbers growth, 365-366 cultural drivers of change and, 195 cultural services, 423-424 diseases, emerging, 271 drylands, 267, 487-491 economic development, 308-309, 457 energy use and production, 313 erosion risk, 356-358 eutrophication, 277 extreme events, 140

fertility rates, 305 fertilizer use, 328-330 fish consumption and production, 340-343 fisheries, 275 food demand, 333 food production, 331-332, 501 freshwater resources, 346-353 genetic resources, 353-354 genetically modified organisms, 257 greenhouse gas emissions, 315 Gulf of Mexico hypoxia, 279-283 human well-being, 427-428, 456, 474 community implications, 503-504 freedom and choice, 269, 422 health, 269, 418 material needs, 267-269, 415-416 social relations and security, 269, 421 invasive species, 278-279 involuntary parks, creation of, 261 irrigation area growth, 336 irrigation efficiency, 367 land use or land cover change, 323-327, 528 migration rates, 305 mining and fossil fuel extraction, 330 mortality rates, 305 natural capitalism, 136, 474 NGOs and, 508, 509 outcomes for ecosystem services and human wellbeing (2050 compared with 2000), 9 policy-making for, 474 pollination, 359-360 population size, 305-307 private-sector response strategies and options, 513 proactive policies of, 227, 436, 456 provisioning and regulating services, 362-363, 423 purpose of, 5, 6, 121 sea level rise, 322 sociopolitical drivers of change, 312 supporting ecosystem services, 360 surprise, 365, 424-425 synopses of, 121, 128, 135-137, 225 technology, 310-311, 474 trade and food prices, 337-338 trade-offs between ecosystem services, 438, 474 transitioning into another scenario, 141, 142 water purification, 359 wetlands, 484-487 years 2000-15, 255-258 green revolution, 255-256 isolated islands and globalization, 258 transportation innovation in Latin America, 256-258, 259 years 2015-30, 258-262 consolidation of globalization, 258-261 green design and ecological agriculture, 262 urban eco-development, 261-262 years 2030-50, 262-263 eco-technology, 263 eco-urbanism, 263 technocrats' role, 262-263 year 2050, 263-264 vear 2050-2100, 264 Technology. See also Science and technology drivers agricultural. See Agriculture

560 Ecosystems and Human Well-being: Scenarios

in scenarios, 152, 309-311, 311, 461 innovation and change, 196 Order from Strength scenario and, 134 scenario focusing on, 128. See also TechnoGarden scenario Temperature change. See Climate change Temporal scales ecosystem service interactions and, 434 linkages with spatial scales, 150-151, 151, 453 Temporal trade-offs, 444 Terrestrial biodiversity, 380-392. See also Convention on Biological Diversity (CBD) atmospheric deposition and, 391-392, 392-393 biome shifts and, 390-391, 391 climate change and, 387-391, 391, 393 comparison across scenarios, 384-392 description of Terrestrial Biodiversity Model, 166-169, 169 global species losses, estimating, 382 IMAGE and, 380 integrating environmental pressures on, 392, 393-394 local species losses, estimating, 377, 382 loss of species through loss of habitat, 12-13, 13, 377, 384-385, 385-386, 393, 476 modeling changes in, 154-155 plant diversity as determined by climate patterns, 530 species-area relationship (SAR) and, 380-381, 392 tick diversity in Africa, 390, 531 uncertainties in extinction predictions, 382-384, 383-384 vascular plants, 381-382, 381-382, 394 loss through loss of habitat, 385-387, 387-389 Theories and ideas relevant for scenarios, 52-59 application of theories, 58-59, 64 community ecology and, 54-56 disturbance, succession, and patch dynamics, 55-56 evolutionary theory, 52 food webs, bioaccumulation, and trophic cascades, 56 hierarchy theory, 52-54 island biogeography, 54-55 knowledge gaps, 47, 59 landscape ecology and ecosystem ecology, 56-57 prediction, forecasting, and uncertainty, 57-58 systems approaches, 56-57 3E models, 106 Tick diversity in Africa, 390, 531 Time scale of assessments, 30, 39, 151, 450, 453-454 TOMS (Terrain-following Ocean Modeling System), 99 Tourism Adapting Mosaic scenario and, 135, 252 as economic driver, 189-191 ecological impacts of, 190, 213-214, 476 spread of disease and, 53 Trade Adapting Mosaic scenario and, 134 food prices and, 337-338, 338 Global Orchestration scenario and, 132 income growth and, 184 liberalization, effect of, 4, 175, 186 species introductions and, 377-378, 402, 402 Trade-offs, 13-14, 47, 300, 431-448

case studies, 438–442, 442 choice of ecosystem service trade-offs, 443 classification of, 433, 434, 434 comparison across scenarios, 363–364, 433, 442–445, 474 defined, xxii, 434 lessons learned and, 454 slowly changing factors and, **6**, 443–444 spatial, 444–445 temporal, 444 unknown and unanticipated, 443 Traditional knowledge, use of, 32 Transformation learning, 62 Trophic cascades, 56, 61 Tropical deforestation, 212–213

U

Uganda, phosphorus use and trends in, 205 Uncertainty, 39, 57-58. See also Surprise comparison across scenarios, 364-365 control and, 59-60, 60 development of scenarios and, 155-156, 156 examples of deep uncertainties, 453 marine populations and, 96-97 of agricultural estimates, 343-344 of extinction predictions, 382-384, 383 of water availability estimates, 351-352 scenarios and, 285-286, 524 United Kingdom fertilizer use and trends in, 205, 206 invasion of non-native plant species, 211 United Nations Agenda 21, 42, 208 Convention on Biological Diversity. See Convention on Biological Diversity (CBD) Convention on Desertification. See Convention to Combat Desertification Environment Programme, 186. See also Global Environment Outlook Food and Agriculture Organization. See Food and Agriculture Organization (FAO) population scenarios developed by, 304 United States. See also U.S. Department of Agriculture (USDA) Endangered Species Act, 63 energy and productivity, 187 fertilizer use in, 440, 443 lakes in Midwest and management for resilience, 61 lakeshore development in, 439 water quality and biological invaders in, 441 Urban growth and urbanization as driver of change, 209 comparison across scenarios, 279, 279-280 ecosystem consequences of, 213 food consumption and, 183 spread of disease and, 53 U.S. Department of Agriculture (USDA), 81-83 Utilitarian value paradigm, 30-31

V Value

associated with ecosystem services, 30-31, 31, 63

of ecological scenarios, 51–52 Vascular plants. *See* Terrestrial biodiversity Vertical integration, 103 Volition, 39 Vulnerability and human well-being, 411, 412–413, 424–425, 466. *See also* Surprise Vulture declines in India, 439

W

War and conflicts, effect of, 192, 193 Order from Strength scenario and, 425 Water purification, 358-359. See also Drinking water quality Water resources biodiversity loss and, 392-398. See also Freshwater biodiversity changes expected in, 300 comparison across scenarios, 345-353, 346-349 drinking water. See Drinking water quality eutrophication models, 88-89, 90. See also Eutrophication fertilizer application's effect on, 13, 14 forecasting changes in quality in, 87-90 future demand for, 10, 11, 344-353 inverse relationship with agricultural production, 435 phosphorus cycling and water quality, 87-90 purification, 358-359 recycling and biotic effects models, 88-89 return flows and water quality, 348-351, 351 uncertainty of estimates for, 351-352 Water stress, 347-348, 349 WaterGAP (Water Global Assessment and Prognosis) model, 153-154, 394 description of, 160-161, 162-163 Wealth-poverty gap. See Poverty-wealth gap Well-being. See Human well-being Wetlands, future of, 12, 265-267, 287, 288-291, 398, 476 trade-offs, 440, 442, 446 Wetlands Convention. See Ramsar Convention on Wetlands White pox disease, 211 Women's rights and Millennium Development Goals, 493 Working for Water program (South Africa), 504 World Bank food production and demand projections, 82 - 83World Business Council for Sustainable Development, 40-41. 43 World Commission on Environment and Development report (1987), 187 World Health Organization, 416 World Summit on Sustainable Development, 475, 494. See also Johannesburg Declaration World Tourism Organization, 190 World Trade Organization, 239, 474 World Water Vision, 41, 148

Ζ

Zambia mine effluent remediation by natural wetlands, 440, 442, 443, 446 Zebra mussel invasion, 210, 441, 445

Island Press Board of Directors

- Victor M. Sher, Esq. (Chair), Sher & Leff, San Francisco, CA
- Dane A. Nichols (Vice-Chair), Washington, DC
- Carolyn Peachey (Secretary), Campbell, Peachey & Associates, Washington, DC
- Drummond Pike (Treasurer), President, The Tides Foundation, San Francisco, CA
- Robert E. Baensch, Director, Center for Publishing, New York University, New York, NY
- David C. Cole, President, Aquaterra, Inc., Washington, VA
- Catherine M. Conover, Quercus LLC, Washington, DC
- Merloyd Ludington, Merloyd Lawrence Inc., Boston, MA
- William H. Meadows, President, The Wilderness Society, Washington, DC
- Henry Reath, Princeton, NJ
- Will Rogers, President, The Trust for Public Land, San Francisco, CA
- Alexis G. Sant, Trustee and Treasurer, Summit Foundation, Washington, DC
- Charles C. Savitt, President, Island Press, Washington, DC
- Susan E. Sechler, Senior Advisor, The German Marshall Fund, Washington, DC
- Peter R. Stein, General Partner, LTC Conservation Advisory Services, The Lyme Timber Company, Hanover, NH
- Diana Wall, Ph.D., Director and Professor, Natural Resource Ecology Laboratory, Colorado State University, Fort Collins, CO
- Wren Wirth, Washington, DC